

137 - 154

Thurrock - An ambitious and collaborative community which is proud of its heritage and excited by its diverse opportunities and future

Lower Thames Crossing Task Force

The meeting will be held at 6.00 pm on 10 December 2018

Council Chamber, Civic Offices, New Road, Grays, Essex, RM17 6SL

Membership:

Councillors Peter Smith (Chair), Gerard Rice (Vice Chair), John Allen, Luke Spillman, Andrew Jefferies, Tom Kelly, Terry Piccolo, Jane Pothecary, and Sue Shinnick

Substitutes:

6

Councillors Russell Cherry and Mike Fletcher

Task Force Priorities List

Agenda

Open to Public and Press

Page 1 **Apologies for Absence** 2 **Minutes** 5 - 12 To approve as a correct record the minutes of the Lower Thames Crossing Task Force meeting held on 12 November 2018. 3 **Items of Urgent Business** To receive additional items that the Chair is of the opinion should be considered as a matter of urgency, in accordance with Section 100B (4) (b) of the Local Government Act 1972. 4 **Declaration of Interests** 5 **Statutory Consultation Response** 13 - 136

Queries regarding this Agenda or notification of apologies:

Please contact Lucy Tricker, Democratic Services Officer by sending an email to direct.democracy@thurrock.gov.uk

Agenda published on: 5 December 2018

Information for members of the public and councillors

Access to Information and Meetings

Members of the public can attend all meetings of the council and its committees and have the right to see the agenda, which will be published no later than 5 working days before the meeting, and minutes once they are published.

Recording of meetings

This meeting may be recorded for transmission and publication on the Council's website. At the start of the meeting the Chair will confirm if all or part of the meeting is to be recorded.

Members of the public not wishing any speech or address to be recorded for publication to the Internet should contact Democratic Services to discuss any concerns.

If you have any queries regarding this, please contact Democratic Services at Direct.Democracy@thurrock.gov.uk

Guidelines on filming, photography, recording and use of social media at council and committee meetings

The council welcomes the filming, photography, recording and use of social media at council and committee meetings as a means of reporting on its proceedings because it helps to make the council more transparent and accountable to its local communities.

If you wish to film or photograph the proceedings of a meeting and have any special requirements or are intending to bring in large equipment please contact the Communications Team at CommunicationsTeam@thurrock.gov.uk before the meeting. The Chair of the meeting will then be consulted and their agreement sought to any specific request made.

Where members of the public use a laptop, tablet device, smart phone or similar devices to use social media, make recordings or take photographs these devices must be set to 'silent' mode to avoid interrupting proceedings of the council or committee.

The use of flash photography or additional lighting may be allowed provided it has been discussed prior to the meeting and agreement reached to ensure that it will not disrupt proceedings.

The Chair of the meeting may terminate or suspend filming, photography, recording and use of social media if any of these activities, in their opinion, are disrupting proceedings at the meeting.

Thurrock Council Wi-Fi

Wi-Fi is available throughout the Civic Offices. You can access Wi-Fi on your device by simply turning on the Wi-Fi on your laptop, Smartphone or tablet.

- You should connect to TBC-CIVIC
- Enter the password **Thurrock** to connect to/join the Wi-Fi network.
- A Terms & Conditions page should appear and you have to accept these before you can begin using Wi-Fi. Some devices require you to access your browser to bring up the Terms & Conditions page, which you must accept.

The ICT department can offer support for council owned devices only.

Evacuation Procedures

In the case of an emergency, you should evacuate the building using the nearest available exit and congregate at the assembly point at Kings Walk.

How to view this agenda on a tablet device



You can view the agenda on your <u>iPad</u>, <u>Android Device</u> or <u>Blackberry Playbook</u> with the free modern.gov app.

Members of the Council should ensure that their device is sufficiently charged, although a limited number of charging points will be available in Members Services.

To view any "exempt" information that may be included on the agenda for this meeting, Councillors should:

- Access the modern.gov app
- Enter your username and password

DECLARING INTERESTS FLOWCHART – QUESTIONS TO ASK YOURSELF

Breaching those parts identified as a pecuniary interest is potentially a criminal offence

Helpful Reminders for Members

- Is your register of interests up to date?
- In particular have you declared to the Monitoring Officer all disclosable pecuniary interests?
- Have you checked the register to ensure that they have been recorded correctly?

When should you declare an interest at a meeting?

- What matters are being discussed at the meeting? (including Council, Cabinet, Committees, Subs, Joint Committees and Joint Subs); or
- If you are a Cabinet Member making decisions other than in Cabinet what matter is before you for single member decision?



Does the business to be transacted at the meeting

- relate to; or
- · likely to affect

any of your registered interests and in particular any of your Disclosable Pecuniary Interests?

Disclosable Pecuniary Interests shall include your interests or those of:

- · your spouse or civil partner's
- a person you are living with as husband/ wife
- a person you are living with as if you were civil partners

where you are aware that this other person has the interest.

A detailed description of a disclosable pecuniary interest is included in the Members Code of Conduct at Chapter 7 of the Constitution. Please seek advice from the Monitoring Officer about disclosable pecuniary interests.

What is a Non-Pecuniary interest? – this is an interest which is not pecuniary (as defined) but is nonetheless so significant that a member of the public with knowledge of the relevant facts, would reasonably regard to be so significant that it would materially impact upon your judgement of the public interest.

Pecuniary

If the interest is not already in the register you must (unless the interest has been agreed by the Monitoring Officer to be sensitive) disclose the existence and nature of the interest to the meeting

If the Interest is not entered in the register and is not the subject of a pending notification you must within 28 days notify the Monitoring Officer of the interest for inclusion in the register

Unless you have received dispensation upon previous application from the Monitoring Officer, you must:

- Not participate or participate further in any discussion of the matter at a meeting;
- Not participate in any vote or further vote taken at the meeting; and
- leave the room while the item is being considered/voted upon

If you are a Cabinet Member you may make arrangements for the matter to be dealt with by a third person but take no further steps

Non- pecuniary

Declare the nature and extent of your interest including enough detail to allow a member of the public to understand its nature

You may participate and vote in the usual way but you should seek advice on Predetermination and Bias from the Monitoring Officer.

Our Vision and Priorities for Thurrock

An ambitious and collaborative community which is proud of its heritage and excited by its diverse opportunities and future.

- 1. **People** a borough where people of all ages are proud to work and play, live and stay
 - High quality, consistent and accessible public services which are right first time
 - Build on our partnerships with statutory, community, voluntary and faith groups to work together to improve health and wellbeing
 - Communities are empowered to make choices and be safer and stronger together
- 2. **Place** a heritage-rich borough which is ambitious for its future
 - Roads, houses and public spaces that connect people and places
 - Clean environments that everyone has reason to take pride in
 - Fewer public buildings with better services
- 3. **Prosperity** a borough which enables everyone to achieve their aspirations
 - Attractive opportunities for businesses and investors to enhance the local economy
 - Vocational and academic education, skills and job opportunities for all
 - Commercial, entrepreneurial and connected public services

Minutes of the Meeting of the Lower Thames Crossing Task Force held on 12 November 2018 at 6.00 pm

Present: Councillors Peter Smith (Chair), Gerard Rice (Vice-Chair),

Qaisar Abbas (arrived 18.04), Andrew Jefferies, Tom Kelly,

Jane Pothecary (arrived 18.01) and Sue Sammons

Apologies: Councillor John Allen and Peter Ward, Business Representative

In attendance: Steve Cox, Corporate Director Place

Anna Eastgate, Assistant Director - Lower Thames Crossing

Mary Patricia Flynn, Strategic Lead - Communications Helen Forster, Strategic Lead - Place, Environment and

Community Public Health

lan Wake, Director of Public Health

Natalie Warren, Community Development and Equalities

Manager

Lucy Tricker, Democratic Services Officer

Laura Blake, Thames Crossing Action Group Representative

Linda Mulley, Resident Representative

Westley Mercer, Thurrock Business Board Representative

John Speakman, Business Representative

Dermot Scanlon, Peter Brett Associates

David Manning, Highways England – Development Director Chris Stratford, Highways England – LTC Stakeholder

Engagement and SoCG Advisor

Before the start of the Meeting, all present were advised that the meeting may be filmed and was being recorded, with the audio recording to be made available on the Council's website.

25. Apologies for Absence

Councillor John Allen sent his apologies. Peter Ward, Thurrock Business Representative sent his apologies, and John Speakman acted as his substitute.

26. Minutes

The minutes of the Lower Thames Crossing Task Force meeting held on 15 October 2018 were approved as a correct record.

27. Items of Urgent Business

There were no items of urgent business.

28. Declaration of Interests

There were no interests declared.

29. Highways England Update on Consultation

The Highways England (HE) Development Director began by stating the consultation process was almost halfway through, with 4 events and 1 mobile event already held across the borough. He described how there were 3 more events in Thurrock those being: 14 November at the Linford Methodist Church; 16 November at the Brandon Groves Community Centre; and 7 December at Chadwell St Mary Village Hall. He also stated there were 8 more mobile events happening throughout November and December, the details of which were on the LTC website. The HE Development Director went on to discuss how responses to the consultation had been high, with over 500 responses per day. He then listed the main themes of consultation responses so far, which were:

- Concern with the location of the proposed route, although residents recognised the need to relieve traffic at the Dartford Crossing and A13.
- Concern with the A13 junction and the lack of West facing slip roads.
- Discussion of the height of the route and how this could have visual impacts and impact on air quality.
- The lack of the Tilbury link road and how this may affect businesses within the area.
- How the LTC will help businesses within Thurrock.
- The change to 3 lanes and how this may increase traffic noise and air pollution.
- The removal of spoil and construction traffic on the local road network as building work will be happening on site for 6 years.
 The HE Development Director explained that in the New Year detailed traffic assessments would be taking place which would look at this issue.
- Local issues such as the realignment of Rectory Road. The HE
 Development Director asked residents to include local issues in
 their consultation responses.
- The proposed rest/service area and the impact this could have on residents. The HE Development Director discussed this issue and stated that the rest area would help stop the problem of HGVs parking on local roads, and would include charging points to promote good air quality in the borough.

The HE Development Director summarised by asking residents to continue to submit consultation responses, and asked them to encourage others to do the same.

The Chair began by stating that all panel members had attended at least one event and then opened the floor to questions. The Vice-Chair initiated discussion and raised concern that residents outside the redline boundary had been informed by their bank that Highways England had written to them regarding the LTC proposals. He asked if residents outside the redline boundary, who wanted to sell during the construction period, had lawful provision that Highways England would buy their homes. He stated that he felt worried residents would become 'land locked' by the scheme. The HE Development Director replied that compensation was available for those outside the redline boundary, and residents concerned should visit an event or go online to the LTC website. He stated that 350,000 leaflets had been dropped to affected inhabitants. The Vice-Chair asked if the Task Force could see the letter sent to banks by Highways England, as well as leaflets dropped. He felt it was important for people to be able to sell their homes if they chose and receive good guidance on how to claim for compensation.

The Resident Representative continued the discussion on compensation by stating that it did not solve the issue of people being able to sell their homes, as they would still be 'land locked', and felt Highways England needed to go further. She believed that if Highways England had contacted people's banks, then it should be compulsory for them to buy the houses. The HE Development Director replied that a team of caseworkers were on hand to talk with landowners on a one to one basis. The Thames Crossing Action Group (TCAG) Representative then discussed the issue that people were waiting up to 15 working days for a response from the Highways England property team and asked if this could be improved. The HE Development Director replied that he would take this away and look into it.

The TCAG Representative then asked what plans Highways England had to reduce carbon emissions during construction. The HE Development Director replied that Highways England would undertake traffic modelling to show carbon emissions and then work on ways to mitigate this. He continued by saying Highways England had to work to construction code to reduce issues such as dust, air and noise pollution. He added that Highways England were also looking into using electric vehicles during the construction period.

The Vice-Chair then questioned what Highways England were doing to protect communities such as Chadwell St Mary, Bulpan and Orsett along the route, such as cut and cover to protect people from the risks of COPD. He added that the proposed route fell within 500 yards of properties in Chadwell St Mary, and the depth of the route was still unclear. The HE Development Director replied that the project was being delivered through the National Policy Statement framework which means they have to mitigate social and economic effects of the route, and therefore protect local communities. He described how Highways England had explored cut and cover, and the

reasons for rejecting the proposal had been discussed at the last Task Force meeting. He added that the route had been lowered after the November 2017 route announcement, and false cutting would be pursued which would include embankments on either side of the road to reduce visual and noise impacts.

The Resident Representative felt that Highways England were not meeting LTC objectives as set out in their Innovation, Technology and Research documents, and that health and environmental effects were not being mitigated against. She continued by stating the route lacked efficiency as people would have to drive to Stanford and back on themselves to access the route. She added that the route should be put under the railway line, and should include cut and cover, to improve the local road network. The HE Development Director replied that Highways England had to show the Planning Inspectorate they are mitigating effects of the route, and in addition two external bodies would be reviewing the route submission. He continued that everything was open to consultation, but that LTC would provide relief around the A13 and Stanford.

The TCAG Representative questioned what would happen when an incident occurred at the Dartford Crossing, M25 or LTC, as traffic would back up along the A13 which may inhibit emergency vehicles. The HE Development Director responded that they were working with the police and fire authorities and they were involved in the design. He continued that the LTC would increase capacity across the river by 90%, as now when an incident occurred at the Dartford Crossing, it could be shut for between 3 and 5 hours. He also stated that Highways England were working on ways to inform people better when incidents were occurring which would use the latest technology. The Chair continued the debate by discussing how Highways England had recently objected to a planning application in the borough which would have placed additional load on Junction 30, as he felt the LTC would increase traffic at Junction 30 anyway. The HE Development Director answered that the LTC would provide between 30% and 70% relief at west bound Junction 30.

30. Task Force Priorities List

The Assistant Director Lower Thames Crossing began by discussing how Cllr Kelly had requested the Task Force Priorities List to be a standing item on the agenda, to make sure the questions remained at the forefront of the Task Force's mind. She described how the format had changed since the last agenda, as it was now presented in a table, with responses to questions added. She added how Highways England had responded to the majority of questions asked, although a couple had not been answered as the Task Force Priorities List had been sent to them late last week. She stated that items 1d, 5a, 6b, 6d and 7h were original questions, but 8 and 9 had been added which had emerged from consultation events. She asked if members had identified any new questions and were happy with the format.

Cllr Pothecary began by discussing the Health Impact Assessment (HIA) and asked when the Task Force would see this document, and what methodology

had been used to produce it. The Assistant Director Lower Thames Crossing replied that Highways England had agreed to produce a full HIA, in-line with that produced for the M4 project. She discussed how Thurrock Council had formulated a group with other affected local authorities and together they had produced a joint letter which stated what the HIA should cover, to which Highways England had agreed. She described how it takes time to produce as it is a large scheme and Thurrock Council had asked for lots of detail. She mentioned that the HIA ran in parallel with the scheme, and no tangible documents would be produced until the Development Consent Order (DCO) submission.

The Vice-Chair then discussed point 5e in the Task Force Priorities List and how the new crossing would affect areas such as the Mardyke Valley. He also asked if Thurrock would be involved in the design, and could help protect residents. The Assistant Director Lower Thames Crossing replied that Highways England have to be compliant with the National Policy Statement, and as a part of this had to produce a HIA to mitigate effects. She also stated that in addition, there is a National Policy Statement provision to enhance the area. She discussed how Officers regularly met with Highways England to discuss the design, although for the National Policy Statement only a level of design for structure is needed. She continued by reiterating that Thurrock want a say in the design panel, but that Highways England will only do detailed designs in stage 5 of the scheme, after the Development Consent Order, when contractors are bought in. The Resident Representative queried point 5e and the elevation of the route around East Tilbury, Linford and the railway line. The Assistant Director Lower Thames Crossing added that she would like a more detailed answer to point 8 of the Task Force Priorities List.

31. Verbal Update: Response to Consultation

The Representative from Peter Brett Associates (PBA) stated that they had considered the Task Force Priorities List and the Mitigation Schedule, and the response to Highways England would consider the following concerns:

- National Policy Statement and testing whether Highways England's design achieved what was laid out in the policy framework.
- Design principles and mitigation in terms of transport, heritage and future-proofing.
- Specific designs such as the Tilbury link road, the rest area and Orsett Cock roundabout junction.
- Specific issues including environment and health impacts, such as air quality, flood risks and risks to public health.
- Making Highways England aware of the impact on Council operations.
- The Development Consent Order, adequacy of consultation, and discharge of requirements.

Next steps such as traffic modelling and design.

The Vice-Chair felt that as projects such as HS2 were spending £2billion on cut and cover tunnels in London, the LTC should consider it in urban areas in Thurrock, some of which were less than 500 yards from the route. He felt that Highways England should be taken to judicial review and the high court to challenge them. The Representative from PBA replied that once the results were back from the HIA, Highways England could then be pressured to provide mitigation.

The TCAG Representative asked if the Task Force could receive the minutes from meetings held between Officers and Highways England. The Corporate Director Place replied that too many meetings occurred for this to be a possibility, but a summary could be provided at a future Task Force meeting.

32. Verbal Update: Business Views

The Thurrock Business Board Representative began by stating at the most recent meeting of the Thurrock Business Board they had discussed 'what was in it for Thurrock' in regards to the LTC. He discussed how they felt Highways England lacked vision around the A13 and Tilbury link, as well as the proposed rest area. He mentioned the Local Plan, and how the scheme could impact future housing, regeneration, and movement of goods around the borough. He felt that that the additional cost of the Tilbury link road would be offset by the connectivity it could bring to businesses. The HE Development Director replied that he would be happy to meet with the Thurrock Business Board to discuss, as Highways England were already meeting regularly with Tilbury Port. The Thurrock Business Board Representative stated that he would welcome meetings between the two, and in this time of economic uncertainty, as Thurrock was fundamental to the UK economy, improvement to the A13 and a Tilbury link road should be considered further. He went on to state the Thurrock Business Board felt the LTC was simply a 'big bypass' that wouldn't benefit the area, particularly without the Tilbury link road. The HE Development Director replied that the LTC would improve journey times by 30%, which would provide extra capacity for businesses. He went on to describe how there was not enough traffic for a south bound Tilbury link, with only 18-20 lorries per hour in peak times. He added there may be future possibility to expand as Tilbury port and surrounding businesses grow.

The Chair then asked what was in the scheme for residents and businesses, as he agreed that the current form of the route was a bypass. The TCAG Representative added that the A1089 southbound served not just the port, but other businesses and residents too. She added that if there was enough traffic to justify a northbound link, there must be enough traffic to justify a southbound link, as if traffic travelled northbound it would have to go southbound first. The HE Development Director replied that northbound access to the LTC would decrease journey times by 30%, which was critical for expansion of the port. He added it would also decrease journey times on the A13 and M25. The Chair added that he did not want to see mistakes

made 20 years ago with the A13 and East facing slips repeat itself on the LTC. The HE Development Director responded that they were working with the Department for Transport and local businesses to look at connectivity across the borough.

The Vice-Chair asked if the road was fit for a 100+ years, as to be environmentally friendly Highways England should consider a dual tunnel with a rail link to reduce the need for HGV freight. The HE Development Director discussed how rail had been considered but there was not a viable business case for this. He mentioned how tramways had also been discussed with private franchises, and again no business case had been viable. The Corporate Director Place added how this issue had been raised in the mitigation schedule, but they had not been aware of the tramways.

The Resident Representative then mentioned how the A13 was not just a network road, but also served local people and the impact the scheme would have on local traffic. The HE Development Director responded that a traffic model had been shared with Officers and the relief provided by LTC would speed up journey times. He added that a study of the A13 with every facing slip road connected had been conducted and was found to negatively affect the local road network.

33. Next Steps for Consultation: Timeline and Decision Making

The Corporate Director Place described how the council had asked for additional time to respond to the consultation, to be able to discuss the response at Full Council in January, but this had been denied by Highways England. He confirmed that the council now had until the 20 December to respond and make a strong case. He added that the draft council response would now go to Full Council on 28 November, and then to the Task Force on 10 December to reflect on Full Council's comments and add their own. He mentioned the mitigation schedule would be on the December Task Force meeting to consider this again. The Chair stated that there would not be much time between considering Full Council and the Task Force comments and submitting the council's response. The Assistant Director Lower Thames Crossing clarified they had 5 weeks and 3 days to consider thousands of pages of documents. She added this was because Highways England delayed the start of consultation; and therefore it does not fit in with the council's governance process.

The Chair asked if the Council had enough resources and people to deal with formulating the council's response. The Corporate Director Place replied that they did, but were under a lot of pressure. He added that the Council also had the help of the external consultancy, Peter Brett Associates. The TCAG Representative asked why Highways England cannot extend the deadline to receive the council's response. The Assistant Director Lower Thames Crossing explained that the minimum time for consultation was 28 days, and as Highways England had provided 10 weeks they had done their statutory duty, even though the Council had asked for 12 weeks consultation.

The Resident Representative added that filling out the response form alone was a difficult task, as many answers had to be cross-referenced with the consultation booklet which takes time. She felt that the Council were fully justified in asking for a time extension to submit their response. The Assistant Director Lower Thames Crossing confirmed she would write again to Highways England on behalf of the Task Force to formalise comments made on the extension of the deadline.

34. Work Programme

The Chair suggested that the Task Force invite members of the South East Local Enterprise Partnership (SELEP) and Essex County Council to a Task Force meeting, as they were pro-LTC and it would be an opportunity to test where they were coming from.

The meeting finished at 19.12

Approved as a true and correct record

CHAIR

DATE

Any queries regarding these Minutes, please contact Democratic Services at Direct.Democracy@thurrock.gov.uk

10 December 2018	ITEM: 5	
Lower Thames Crossing Task Force		
Statutory Consultation Response		
Accountable Assistant Director: Anna Eastgate, Assistant Director – Lower Thames Crossing		
Accountable Director: Steve Cox, Corporate Director Place		
This report is: Public		

Executive Summary

The proposed Thurrock Council response to Highways England's statutory consultation on the proposed Lower Thames Crossing is attached to this report and covers the Council's response as a Local Authority and a land owner.

This response will be considered by Full Council on 11 December 2018.

1. Recommendations

1.1 That the Task Force comments on the Council's proposed response to Highways England on the Lower Thames Crossing consultation.

2. Introduction and Background

2.1 The attached report sets out the proposed response of the Council to the Statutory Consultation from Highways England (HE) on the proposals for the Lower Thames Crossing (LTC) which commenced on 10 October 2018 and closes on 20 December 2018.

3. Issues, Options and Analysis of Options

- 3.1 The Council's consultation response as a Local Authority statutory consultee is set out in full at Appendix A. The response is detailed and includes a technical assessment of the consultation scheme. The Council's proposed position in relation to the consultation scheme has three strands as follows:-
 - (i) the Council has an in-principle objection to the proposal as it gives rise to substantial harm to the borough;
 - (ii) the consultation material has substantial information gaps, inaccurate assessments and under reporting of impacts, such that the effect of the scheme has not been and cannot be properly considered and;
 - (iii) if the scheme were to proceed, there will need to be substantial changes to mitigate and compensate for the worst of its impacts

(although the Council does not believe full mitigation of these impacts can be secured).

- 3.2 The summary of the detail of the proposed consultation response is as follows On the basis of the consultation information provided, including the information set out in the Preliminary Environmental Information Report (PEIR), the following conclusions and recommendations to HE are presented in this report:
- 3.2.1 The Consultation Scheme does not meet several of the national and HE's strategic policy tests and scheme objectives, particularly relating to option testing, the delivery of economic growth and achieving sustainable local growth;
- 3.2.2 The Consultation Scheme does not make provision for, and is inconsistent with, the housing and development potential for Thurrock and the aspirations for the Borough and for the wider South Essex area as set out in the emerging Local Plan;
- 3.2.3 There are specific design elements of the Consultation Scheme which require modification and/or further consideration by HE in order to contribute to meeting the Government's and LTC's policy and scheme objectives. These are:
 - a. Re-instatement of the Tilbury Link Road into the Consultation Scheme;
 - b. Options for alternatives sites inside and outside the Borough for the proposed Rest and Services Area (RaSA) proposed in East Tilbury;
 - Reconfiguration of the A13 connections: Orsett Cock junction, A13 widening works and Manor Way junction, and the alignment of Rectory Road;
 - d. Alternative design options for the treatment of the crossing through the Mardyke Valley to reduce potential adverse environmental effects;
 - e. Alternative design options for the treatment of the viaduct over the Tilbury Loop Line to reduce potential adverse environmental effects;
 - f. Consideration and assessment of suitable alternative locations for the Traveller site at Gammon Field which will be affected by the LTC and;
 - g. Proposed physical design mitigation to address potential adverse effects on the Borough's residents eg bunds, cut and cover tunnels or lowering vertical alignment particularly where it is close to residential areas.
- 3.3 A summary of the Council's position in terms of affected landholdings can be found in Appendix A.

4. Reasons for Recommendation

- 4.1 The Task Force are asked to consider and comment on the Council's response to the statutory consultation ahead of the Full Council meeting on 11 December 2018.
- 5. Consultation (including Overview and Scrutiny, if applicable)
- 5.1 As set out in attached Full Council paper.
- 6. Impact on corporate policies, priorities, performance and community impact

As set out in attached Full Council paper.

7. Implications

7.1 Financial

As set out in attached Full Council paper.

7.2 Legal

As set out in attached Full Council paper.

7.3 **Diversity and Equality**

As set out in attached Full Council paper.

8. Background papers used in preparing the report (including their location on the Council's website or identification whether any are exempt or protected by copyright):

None.

9. Appendices to the report

Appendix A – Full Council paper - Lower Thames Crossing (LTC) – Consultation Response

Report Author:

Anna Eastgate

Assistant Director, Lower Thames Crossing



11 December 2018		ITEM: 3		
Extraordinary Council				
Lower Thames Crossing (LTC) – Consultation Response				
Wards and communities affected:	s affected: Key Decision:			
Report of: Councillor Rob Gledhill, Leader, Councillor Mark Coxshall, Cabinet Member for Regeneration				
Accountable Assistant Director: Anna Eastgate, Assistant Director – Lower Thames Crossing				
Accountable Director: Steve Cox, Corporate Director – Place				
This report is Public				

Executive Summary

This report sets out the draft response of the Council to the Statutory Consultation from Highways England (HE) on the proposals for the Lower Thames Crossing (LTC) which commenced on 10 October 2018 and closes on 20 December 2018.

Members will recall that in April 2017, the preferred route for the proposed LTC was announced. The council has been clear in its unanimous objections to the LTC, setting up the cross-party LTC Taskforce, including resident and business representation, and continued to raise objections to the proposals.

The council has been actively working with stakeholders in sharing its concerns about the proposal including no discernible benefits for Thurrock or the surrounding South Essex areas.

The summary of the detail of the consultation response is as follows:

- 1. On the basis of the consultation information provided, including the information set out in the Preliminary Environmental Information Report (PEIR), the following conclusions and recommendations to HE are presented in this report:
 - The Consultation Scheme does not meet several of the national and HE's strategic policy tests and scheme objectives, particularly relating to option testing, the delivery of economic growth and achieving sustainable local growth;

- ii. The Consultation Scheme does not make provision for, and is inconsistent with, the housing and development potential for Thurrock and the aspirations for the Borough and for the wider South Essex area as set out in the emerging Local Plan;
- iii. There are specific design elements of the Consultation Scheme which require modification and/or further consideration by HE in order to contribute to meeting the Government's and LTC's policy and scheme objectives. These are:
 - a. Re-instatement of the Tilbury Link Road into the Consultation Scheme;
 - b. Options for alternatives sites inside and outside the Borough for the proposed Rest and Services Area (RaSA) proposed in East Tilbury;
 - Reconfiguration of the A13 connections: Orsett Cock junction, A13 widening works and Manor Way junction, and the alignment of Rectory Road;
 - d. Alternative design options for the treatment of the crossing through the Mardyke Valley to reduce potential adverse environmental effects;
 - e. Alternative design options for the treatment of the viaduct over the Tilbury Loop Line to reduce potential adverse environmental effects;
 - f. Consideration and assessment of suitable alternative locations for the Traveller site at Gammon Field which will be affected by the LTC and;
 - g. Proposed physical design mitigation to address potential adverse effects on the Borough's residents eg bunds, cut and cover tunnels or lowering vertical alignment particularly where it is close to residential areas.
- 2. It is considered that the information contained in the consultation materials and the consultation undertaken with HE to date do not satisfactorily explain the options tested which give rise to the configuration of the Consultation Scheme. The traffic modelling output available as part of the consultation materials does not include the results of any option testing and has insufficient detail to understand the impacts of the Consultation Scheme on the local networks as well as residents, businesses, open countryside and designated environmental areas in the Borough.
- 3. Health and Environmental effects: in relation to the information presented in the PEIR, there are significant information gaps and potential under reporting of potential impacts, such that the effects of the scheme have not been and cannot be properly considered. Further engagement is required, particularly in relation to the assessment of health impacts.
- 4. Construction effects: whilst it is acknowledged that the information relating to the construction phase and the proposed off-site and on-site enabling works

are still at an early stage, it is recommended that the Council actively engages with the HE design team to ensure that the areas of potential concern, highlighted in this report, can be appropriately addressed by the team as the scheme design and assessment work progresses. Areas for further engagement are listed in the report.

- 5. Development Consent Order (DCO) process and Environmental Impact Assessment (EIA) scoping: it is considered that the recent changes to the application boundary and the scheme made since the EIA Scoping Opinion was issued are likely to give rise to new or altered likely significant environmental effects. It is recommended that the Consultation Scheme should undergo a further scoping exercise to ensure that all potential likely significant environmental effects are identified and that any Scoping Opinion will reflect the scheme for which consent is being sought.
- 6. The nature of the DCO process is to encourage close and meaningful engagement with the promoter as the design proceeds. A programme of engagement with HE is suggested as one of the next steps in the process, which should cover the following key areas:
 - Emerging Local Plan and delivering growth;
 - Option testing/traffic modelling;
 - Treatment of northern portal;
 - Specific aspects including: Tilbury Link Road, Junctions, Motorway Rest Area, passive provision for potential future development;
 - Health and environmental impacts;
 - Construction phase works and effects, including off- and on-site enabling works, and related mitigation (including the Code of Construction Practice) and;
 - Securing local benefits.

In relation to the Council's landholdings, the response can be summarised as:

- 1. We believe there could be as many as 212 land parcels affected in which the Council has an interest. The effects include direct impacts where the land will be compulsorily acquired either permanently or temporarily as well as impacts arising from a right to claim compensation as a consequence of environmental impacts to a property in a number of ways including affects as a consequence of noise
- 2. Gammon Field travellers site is adversely impacted by the scheme. The Council has statutory obligations to make provision for gypsy and traveller sites and HE must engage with the council to help fulfil these obligations.

- 3. Some parcels of land are either severed or the rights to use the land in the way intended are impacted. HE must engage with the Council to help understand when and how these issues can be minimised
- 4. Loss of value and impacts on residential amenity affects some of the Council's interests for which the Council has an obligation to ensure an appropriate standard of accommodation for its residents
- 5. Loss of potential future development is a concern as the Council will be required to support future growth and regeneration in the Borough which may come forward as a result of the emerging local plan. There is also a specific concern in relation to the proximity of the scheme to Coalhouse Fort and the ability to bring forward opportunities at the site whilst preserving it as a heritage asset
- 6. Some parcels are adversely affected by the diversion of utilities needed to facilitate the LTC. The impact of the utilities as currently shown require further discussion with HE to ensure that there is no further sterilisation of Council land
- 7. Where the scheme is in proximity to public open space there is a concern that there could be a detrimental impact in relation to the enjoyment and use of that space

Despite personal and face to face commitments from Highways England to provide the council with appropriate time to consider the Consultation Document on the LTC, which runs to over thousands of pages, the documents were only provided to the authority on 11 October 2018. The reason for the urgent Council Meeting is that HE has also said it will not allow the authority additional time, on behalf of its residents and businesses, to consider the proposal and impact on the Borough.

This report comprises two parts as follows:-

- (1) The consultation response from the Council in its capacity as a statutory consultee pursuant to Section 42(1)(b) of the Planning Act 2008, that is a local authority for the purposes of the area in which a Development Consent Order (DCO) application is to be made (Appendix A); and
- (2) The consultation response from the Council in its capacity as a landowner pursuant to Section 42(1)(d) of the Planning Act 2008, that is being an owner, lessee, tenant or occupier of land (Appendix B).
- 1. Recommendation(s)
- 1.1 That the Council maintains its opposition to the Lower Thames Crossing in Thurrock and pursuant to Section 42 (1)(b) of the Planning Act 2008 objects in principle to the proposed scheme;
- 1.2 That the Council agrees the consultation responses set out in Appendix A (Local Authority response) and B (Interests in land) and submits these to Highways England by 20 December 2018;

1.3 That the Council agrees to delegate authority to the Chief Executive and Corporate Director Place, in consultation with Group Leaders, Portfolio Holder for Regeneration and Chair of the LTC Task Force to make any final, minor changes to the consultation response which may arise during the consideration of the consultation response by Council on the night;

2. Introduction and Background

Preferred Route Announcement (April 2017) to July 2018

- 2.1 The Secretary of State for Transport announced the preferred route for the Lower Thames Crossing in April 2017. In November 2017, Highways England made a further announcement in relation to changes to the proposed scheme announced seven months earlier. Those changes included a link road at Tilbury to facilitate access to the area south of Tilbury and the removal of the link road from the LTC to the Orsett Cock roundabout. It is understood that these changes were made in response to feedback received to the preferred route announcement earlier that year.
- 2.2 Since November 2017 there has been little further information released or shared either with Thurrock Council or its residents and businesses. During this period however, Thurrock Council has been preparing for the statutory consultation phase of the project. This is the point at which Highways England consult on its proposed application for development consent and represents a significant milestone in being the last opportunity Thurrock Council, its partners, residents and businesses have, to influence the design of the scheme by providing feedback.
- 2.3 Thurrock Council established a Task Force specifically for LTC in September 2017 which is representative of the Council and its affected residents and businesses. Councillors across all three groups are involved and are working alongside representatives from the Thurrock Business Board, Port of Tilbury, residents and the Thames Crossing Action Group. This provides a valuable platform to challenge and review the development of the scheme which has culminated in the production of the mitigation schedule which captures the measures the Task Force want put in place to mitigate the impact and maximise the opportunities of the LTC in the event that it proceeds. This document continues to provide focus and has helped to define Thurrock Council's formal consultation response
- 2.4 One of the key points in the mitigation schedule relates to the inclusion of a Health Impact Assessment (HIA) as part of the development consent order application. Officers worked collaboratively with other neighbouring authorities to bring significant pressure to bear on Highways England to obtain agreement to produce an HIA. This is a significant step forward and will enable that collaboration to continue between the affected authorities to get a positive outcome for the health and wellbeing of residents. However the HIA has not yet been completed and therefore the council is currently unable to

- comment fully on the health impacts of the LTC and any mitigation arising from it. This will form a significant part of the council's ongoing work regarding the LTC post submission of the consultation response.
- 2.5 In July 2018 Highways England also released an enlarged red line boundary for the proposed scheme, increasing the land take from approximately 12 square km to over 21 square km. This change constituted approximately a 68% increase in the land required for the scheme and has had a significant impact upon the Borough and its green belt. Further changes to the red line boundary were made at the beginning of statutory consultation without prior knowledge of this Borough.
- 2.6 As late as September 2018, HE were conducting public information events which included reference to the Tilbury Link Road being part of the scheme. The link road was removed when consultation began on 10 October 2018.

Consultation Scheme

2.7 On Wednesday 10 October 2018, Highways England announced the commencement of its statutory consultation which will run until Thursday 20 December 2018. Further changes have been made to the proposed scheme which is subject to consultation. The main elements of those changes are:

South of the River Thames:

- the tunnel portal has been extended by approximately 600m south. This
 change is as a consequence of a Ramsar site and would reduce the
 impact on this designation;
- Removal of the A226 junction and widening of the M2 and A2 junction

North of the River Thames:

- the removal of the Tilbury link road which was announced in November 2017;
- the inclusion of a Tilbury junction which provides access to a Motorway Rest and Service area;
- routing between Tilbury and A13 junction has been moved approximately 80 metres east as well as lowering the road by approximately 5 metres;
- changes to the design of the scheme at the A1089/A13 junction resulting
 in no access to the LTC (either north or south) from the Orsett Cock
 junction; no eastbound connections to the LTC (either north or south)
 when travelling from the M25 along the A13. Further, no access to the
 A1089 from the southbound LTC onto the A1089 or from the A128 without
 travelling to the Manorway junction
- three lanes of carriageway north of the A13 junction;
- a viaduct across the Mardyke at approximately 5-6 metres high;
- a change to the route near Ockendon to avoid the landfill site;
- the LTC now goes under the M25 and Ockendon Road and widening the M25 up to Junction 29 (this section is in the London Borough of Havering).

- 2.8 Experienced consultants were appointed earlier this year to provide advice and support at an early opportunity to ensure they were up to speed ready to analyse the consultation information and support the Council in producing a robust consultation response.
- 2.9 Highways England was due to commence the statutory consultation in September 2018, however that date slipped by a month. Officers formally wrote to Highways England on 24 October 2018 to seek confirmation of their verbal agreement to allow the Council until after Council in January 2019 by which to submit our consultation response. Despite previous assurances made in person to senior Council members and officers, Highways England then refused an extension until this time and has requested that the Council get a draft response submitted by 20 December 2018 deadline with a view to submitting a final response after Council in January. The issue with this is that Highways England does not have a statutory obligation to take into account any late response and only gave a commitment to the Council to endeavour to take any changes to that response into account. This extraordinary meeting has been arranged in December to ensure a consultation response is submitted before the end of the consultation period which sets out the Council's agreed position. In October 2018 the Council agreed a motion which states: 'We call on the elected Members of Thurrock Council to support any judicial review, or other legal action, that may be possible against Highways England's proposals for the Lower Thames Crossing.'
- 2.10 The impact of this refusal for additional time to analyse thousands of pages of consultation information is that as of the publication date of this report, officers and the consultant team have only had a little over seven weeks to review, analyse and consider the voluminous consultation material. This is considered an inadequate period within which to completely understand and assess the impacts of this nationally significant infrastructure project on the borough, particularly given that over 50% of the scheme is within this Council's administrative area and uses approximately 7% of borough greenbelt land. Further, Highways England does not have a duty to consider a response to statutory consultation which is received after the deadline of 20 December 2018. In summary, HE have placed an almost impossible task on the Council to respond by the deadline of 20 December but, on behalf of residents and businesses, this authority has ensured we will respond as fully and comprehensively as is possible, despite the inappropriate time provided.
- 2.11 Current guidance relating to consultation is set out in DCLG Planning Act 2008: Guidance on the pre-application process March 2015. In that guidance, reference is made to the communities and environment in which infrastructure projects are located and therefore a 'one size fits all' approach is not appropriate. The guidance goes on to reference that consultation should be thorough, effective and proportionate with sufficient time for consultees to understand proposals and formulate a response. Paragraph 30 specifically states that 'The Planning Act recognises the role that local authorities play as

- bodies with expert knowledge of the local community, business and other interests as well as responsibility for development of the local area'.
- 2.12 Part of the role of the Council in the DCO process is to provide an 'Adequacy of Consultation' representation at the point at which any DCO application is made (currently anticipated to be autumn 2019). The Secretary of State, in determining whether to accept the DCO application, must have regard to this representation made by the Council, although this will not be the only determining factor in deciding to accept the application or not, as the case may be. As part of the representation, it is important to note that the Council can reference and evidence issues and concerns from the local community that have been raised about the consultation.

3. Issues, Options and Analysis of Options

- 3.1 Officers continue to make clear the Council's objection in principle to the LTC scheme. This position will not change as a result of the current proposal which delivers very little benefit for local people or indeed does not deliver on Highways England's own scheme objectives 'to support sustainable local development and regional economic growth in the medium to long term' or to 'minimise adverse impacts on health and the environment'.
- 3.2 Officers will continue to engage with Highways England in order to fulfil the Council's statutory obligations and to protect the interests of the borough. This is important in order to comply with the Planning Inspectorate Advice Note two: The role of local authorities in the development consent order process, which states at paragraph 6.2 'Local authorities should engage proactively with a developer even if they disagree with the proposal in principle...Local authorities are not undermining an 'in principle' objection to a scheme by engaging with a developer at the pre-application stage'.
- 3.3 With this in mind, the Council is negotiating a draft Planning Performance Agreement (PPA) which it is intended will provide financial support for resources needed to respond and engage with Highways England on technical matters whilst continuing to object strongly to the scheme. This aligns with the Council's usual practice for major development applications within the borough.
- 3.4 Thurrock residents should continue to be encouraged as much as possible to attend consultation events and engage in the consultation process and submit their responses by the relevant date. It is an important part of the DCO process to provide feedback on the proposals. Highways England has a statutory obligation under Section 49 of the Planning Act 2008 to have due regard to the responses received by the deadline. Residents should also be encouraged to report any concerns they have about the consultation to the Council at the earliest opportunity to ensure that officers can provide the necessary support in an attempt to resolve concerns, albeit this consultation is a Highways England initiative.

- 3.5 The Council's consultation response as a statutory consultee is set out in full at Appendix A. The response is detailed and includes a technical assessment of the consultation scheme. The Council's position in relation to the consultation scheme has three strands as follows:-
 - (i) the Council has an in-principle objection to the proposal as it gives rise to substantial harm to the borough;
 - (ii) the consultation material has substantial information gaps, inaccurate assessments and under reporting of impacts, such that the effect of the scheme has not been and cannot be properly considered and;
 - (iii) if the scheme were to proceed, there will need to be substantial changes to mitigate and compensate for the worst of its impacts (although the Council does not believe full mitigation of these impacts can be secured).
- 3.6 The summary of the detail of the consultation response is as follows:
 - 1. On the basis of the consultation information provided, including the information set out in the Preliminary Environmental Information Report (PEIR), the following conclusions and recommendations to HE are presented in this report:
 - The Consultation Scheme does not meet several of the national and HE's strategic policy tests and scheme objectives, particularly relating to option testing, the delivery of economic growth and achieving sustainable local growth;
 - ii. The Consultation Scheme does not make provision for, and is inconsistent with, the housing and development potential for Thurrock and the aspirations for the Borough and for the wider South Essex area as set out in the emerging Local Plan;
 - iii. There are specific design elements of the Consultation Scheme which require modification and/or further consideration by HE in order to contribute to meeting the Government's and LTC's policy and scheme objectives. These are:
 - a. Re-instatement of the Tilbury Link Road into the Consultation Scheme;
 - b. Options for alternatives sites inside and outside the Borough for the proposed Rest and Services Area (RaSA) proposed in East Tilbury;
 - Reconfiguration of the A13 connections: Orsett Cock junction, A13 widening works and Manor Way junction, and the alignment of Rectory Road;
 - d. Alternative design options for the treatment of the crossing through the Mardyke Valley to reduce potential adverse environmental effects;

- e. Alternative design options for the treatment of the viaduct over the Tilbury Loop Line to reduce potential adverse environmental effects;
- f. Consideration and assessment of suitable alternative locations for the Traveller site at Gammon Field which will be affected by the LTC;
- g. Proposed physical design mitigation to address potential adverse effects on the Borough's residents eg bunds, cut and cover tunnels or lowering vertical alignment particularly where it is close to residential areas.
- 2. It is considered that the information contained in the consultation materials and the consultation undertaken with HE to date do not satisfactorily explain the options tested which give rise to the configuration of the Consultation Scheme. The traffic modelling output available as part of the consultation materials does not include the results of any option testing and has insufficient detail to understand the impacts of the Consultation Scheme on the local networks as well as residents, businesses, open countryside and designated environmental areas in the Borough.
- 3. Health and Environmental effects: in relation to the information presented in the PEIR, there are significant information gaps and potential under reporting of potential impacts, such that the effects of the scheme have not been and cannot be properly considered. Further engagement is required, particularly in relation to the assessment of health impacts.
- 4. Construction effects: whilst it is acknowledged that the information relating to the construction phase and the proposed off-site and onsite enabling works are still at an early stage, it is recommended that the Council actively engages with the HE design team to ensure that the areas of potential concern, highlighted in this report, can be appropriately addressed by the team as the scheme design and assessment work progresses. Areas for further engagement are listed in the report.
- 5. DCO process and EIA scoping: it is considered that the recent changes to the application boundary and the scheme made since the EIA Scoping Opinion was issued are likely to give rise to new or altered likely significant environmental effects. It is recommended that the Consultation Scheme should undergo a further scoping exercise to ensure that all potential likely significant environmental effects are identified and that any Scoping Opinion will reflect the scheme for which consent is being sought.
- 6. The nature of the DCO process is to encourage close and meaningful engagement with the promoter as the design proceeds. A programme of engagement with HE is suggested as one of the next steps in the process, which should cover the following key areas:

- Emerging Local Plan and delivering growth;
- Option testing/traffic modelling;
- Treatment of northern portal;
- Specific aspects including: Tilbury Link Road, Junctions, Motorway Rest Area, passive provision for potential future development;
- Health and environmental impacts;
- Construction phase works and effects, including off- and on-site enabling works, and related mitigation (including the Code of Construction Practice); and
- Securing local benefits.
- 3.7 The Council's consultation response as an affected landowner is set out in full at Appendix B. The Council's position in relation to the consultation scheme is to object to the compulsory acquisition of its land and can be summarised as follows:
 - 1. We believe there could be as many as 212 land parcels affected in which the Council has an interest. The affects include direct impacts where the land will be compulsorily acquired either permanently or temporarily as well as impacts arising from a right to claim compensation as a consequence of environmental impacts to a property in a number of ways including affects as a consequence of noise.
 - 2. Gammon Field travellers site is adversely impacted by the scheme. The Council has statutory obligations to make provision for gypsy and traveller sites and will engage with Highways England to ensure it can fulfil those obligations
 - 3. Some parcels of land are either severed or the rights to use the land in the way intended are impacted. The Council will engage with HE to understand when and how these issues can be minimised
 - 4. Loss of value and impacts on residential amenity affects some of the Council's interests for which the Council has an obligation to ensure an appropriate standard of accommodation for its residents.
 - 5. Loss of potential future development is a concern as the Council will be required to support future growth and regeneration in the Borough which may come forward as a result of the emerging local plan. There is also a specific concern in relation to the proximity of the scheme to Coalhouse Fort and the ability to bring forward opportunities at the site whilst preserving it as a heritage asset
 - 6. Some parcels are adversely affected by the diversion of utilities needed to facilitate the LTC. The impact of the utilities as currently shown require further discussion with HE to ensure that there is no further sterilisation of Council land.

- 7. Where the scheme is in proximity to public open space there is a concern that there could be a detrimental impact in relation to the enjoyment and use of that space.
- 3.8 The process for preparing the Thurrock Local Plan has already been delayed for over 18 months because of the LTC. The red line boundary and proposed route have a significant impact upon the development options in the Borough.
- 3.9 In terms of the next steps for the DCO process, the period after the close of consultation up to May 2019 will be a critical period in the development of the scheme. On the current programme, Highways England will need to freeze the design of the scheme to enable the environmental impact assessment work to be written up and prepare and formulate the DCO application. Notwithstanding the in-principle objection to the scheme, officers will need to engage with Highways England to discuss the consultation response in more detail with a view to Highways England taking account of that response and to enable changes to be made to the scheme. Those changes may require a reconsultation exercise to be undertaken if they are considered to be material changes.
- 3.10 Officers will be working to produce the local impact report which is a statutory function of the Council in the development consent order process. This will be a detailed and considered document which will set out all of the impacts both positive and negative which the scheme could have on the Borough and its interests. This document will come to Council to be agreed in approximately 12 months on the basis of the current programme. The document will be informed by discussion at the LTC Task Force.

4. Reasons for Recommendation

- 4.1 The LTC consultation scheme in its current form delivers causes substantial harm but delivers no local benefit for Thurrock. The Council is unanimous in its current position in this regard.
- 4.2 The Council should, in order to protect the interests of the Borough and its resident and business community, submit an agreed consultation response both as a local authority and as a landowner by the deadline.
- 4.3 The consultation response may need to be amended to include any specific issues which arise as part of the debate. As a consequence, a delegation is sought to enable officers to give effect to those changes.

5. Consultation (including Overview and Scrutiny, if applicable)

5.1 There has been ongoing engagement with the LTC Task Force in the formulation and approach to the Council's consultation response.

Discussions have also taken place with the Thurrock Business Board.

- 6. Impact on corporate policies, priorities, performance and community impact
- 6.1 Lower Thames Crossing will have a significant impact on the emerging Local Plan as well as associated policies and documents.
- 7. Implications

7.1 Financial

Implications verified by: Sean Clark

Director of Finance and IT

The Planning Performance Agreement (PPA) being negotiated currently caps the financial support being provided to the Council which could add to financial pressures. Further the PPA will not provide financial support for anything which is considered to be a statutory function. This includes the response to statutory consultation.

The Council has currently agreed a recurring annual budget of £50k and a further lump sum of £380k from the 2017/18 budget surplus, whilst also funding a dedicated Assistant Director to lead on this work. Cabinet will consider further allocations at their meeting in December 2018.

7.2 Legal

Implications verified by: Benita Edwards

Interim Deputy Head of Law (Regeneration)

This report seeks authority to submit a response to the statutory preapplication consultation being carried out by Highways England as a precursor to its submission of an application for a Development Consent Order ('DCO') in relation to the proposed Lower Thames Crossing, which is classed as a Nationally Significant Infrastructure Project ('NSIP'). The application is expected to be submitted to the Planning Inspectorate in 2019. As the Council will not be the decision-maker in respect of the proposed application, the Council is being consulted in its roles as both statutory consultee and landowner with interest in some of the land comprised in the forthcoming application. The Council will also have an opportunity to participate in the Examination hearings for the DCO.

It should be noted that the DCO process enables the applicant to secure a range of consents (such as planning permission, approvals for highways works and compulsory acquisition of land) that may be required for a scheme. Accordingly, the Council's response should seek to address the key issues raised through the consultation process, which may include (but not be limited to): requirements on the DCO and/or planning obligations that the Council considers should be provided to mitigate the impact of development; the

potential requirement for the stopping up or diversion of highways (including Public Rights of Way and Bridleways); the potential need for highways works and / or Traffic Regulation Orders; any objections that the Council may have including with respect to proposals for acquisition of land (or interests on, under or over land) owned by the Council.

7.3 **Diversity and Equality**

Implications verified by: Rebecca Price

Team Manager - Community Development and

Equalities Adults, Housing and Health

Directorate

In September 2018, the Council prepared a detailed response to HE's Draft Statement of Community Consultation incorporating a series of challenges related to the measures HE would put in place to enable interest groups and individuals with cross cutting protected characteristics (as outlined in the Equality Act 2010) to be engaged and participate in the LTC consultation.

Since the consultation launched on 10th October 2018, a small number of events have been held or organised by HE with the first taking place in Orsett on Tuesday, 16th October. Additional dates for a mobile unit to attend other locations, including those to the East and West of the Borough, have been organised by HE although they are considered to supplement more formal events and may be withdrawn with limited notice. In the meantime, the Council's 'Have my say' web page will continue to provide access to up to date links to the HE website including dates for consultation events in Thurrock.

Whilst Equality and Diversity data is invited in the current LTC Consultation Response Form, it is restricted to a narrow selection of genders, disability, a limited number of ethnicities and age. It is not presently known how this information will support a more thorough understanding of the profile of those individuals or organisations that have provided responses. It is also unknown when and how an Equality Impact Assessment for the scheme will be prepared by HE and nor how it will be informed by health or environmental data either held or already captured by them.

7.4 **Other implications** (where significant) – i.e. Staff, Health, Sustainability, Crime and Disorder)

The scheme includes the proposal to compulsorily acquire land from the Council to facilitate the delivery of the scheme. Some of the land in question is leased in particular some of the land affected which is agricultural land. The true impacts of this will not be understood until the DCO application is submitted and therefore the red line boundary of the scheme will become fixed. Any acquisition of land will be subject to rigorous scrutiny to ensure it passes the legal, policy and guidance tests. Ultimately any land will not be acquired compulsorily until after the DCO were to be granted which on the

current programme is anticipated to be early 2021. The Council would be compensated under the statutory code for compensation for land taken either permanently or temporarily for the scheme.

- 8. Background papers used in preparing the report (including their location on the Council's website or identification whether any are exempt or protected by copyright):
 - Thurrock Council Paper 26 July 2017, Lower Thames Crossing
 - DCLG Planning Act 2008: Guidance on the pre-application process March 2015
 - Planning Inspectorate Advice Note two: The role of local authorities in the development consent order process
 - Lower Thames Crossing Your Guide to Consultation www.lowerthamescrossing.co.uk
- 9. Appendices to the report
 - Appendix A Local Authority Response
 - Appendix B Interests in Land

Report Author:

Anna Eastgate

Assistant Director Lower Thames Crossing, Place





Lower Thames Crossing

Review of Statutory Consultation Documents

Thurrock Council Document Reference - Appendix A

On behalf of Thurrock Council



Project Ref: 43879 | Rev: ISSUED | Date: December 2018





Document Control Sheet

Project Name: Lower Thames Crossing

Project Ref: 43879

Report Title: **Review of Statutory Consultation Documents (Oct 2018)**

Doc Ref: **FINAL ISSUED** December 2018 Date:

	Name	Position	Signature	Date	
Prepared by:					
Reviewed by:	Sarah Matthews	Director	[SM]	03-12-2018	
Approved by:	Dermot Scanlon	Director	[DS]	03-12-2018	
For and on behalf of Peter Brett Associates LLP					

For and on behalf of Peter Brett Associates LLP)
---	---

Revision			Approved

This report has been prepared by Peter Brett Associates LLP ('PBA') on behalf of its client to whom this report is addressed ('Client') in connection with the project described in this report and takes into account the Client's particular instructions and requirements. This report was prepared in accordance with the professional services appointment under which PBA was appointed by its Client. This report is not intended for and should not be relied on by any third party (i.e. parties other than the Client). PBA accepts no duty or responsibility (including in negligence) to any party other than the Client and disclaims all liability of any nature whatsoever to any such party in respect of this report.

© Peter Brett Associates LLP 2018



Contents

Exe	cutive Su	mmary	i			
Acr	onyms an	d Abbreviations	v			
1	Introduction					
	1.1	Overview	1			
	1.2	Purpose of this report	1			
	1.3	Review findings and the Council's position	1			
	1.4	Report structure	3			
2	The Co	nsultation Scheme	5			
	2.1	The Lower Thames Crossing Consultation Scheme	5			
	2.2	Consultation materials	6			
	2.3	Project programme	8			
3	The Str	ategic Importance of Thurrock and the South Essex Region	9			
	3.1	Introduction	9			
	3.2	Thurrock's economy and the role of the LTC	10			
	3.3	Supporting housing growth in the Borough	12			
	3.4	Indirect Effects	15			
	3.5	Environmental impacts	15			
4	National and Strategic Policy Context and LTC Scheme Objectives					
	4.1	Introduction	17			
	4.2	National Policy Statement for National Networks	17			
	4.3	HE Strategy Documents	18			
	4.4	LTC scheme objectives	19			
	4.5	Testing the Consultation Scheme against strategic policy and scheme objectives	19			
5	Review	ing and Testing the Consultation Scheme - Design Elements	24			
	5.1	Introduction	24			
	5.2	Adequacy of options appraisal	24			
	5.3	The Port of Tilbury and Tilbury Link Road	25			
	5.4	Rest and Services Area (RaSA) in East Tilbury	27			
	5.5	A13 connections: Orsett Cock and Manorway junction	27			
	5.6	Proposed road structures, road realignments and control buildings	29			
	5.7	Resilience	31			
	5.8	Public Rights of Way (PRoW) and Green Bridges	32			
	5.9	Effects on the Green Belt	34			
	5.10	Travellers' site	34			
	5.11	Effects on Special Category Land	35			
	5.12	Mitigation for the Operational Scheme	35			
	5.13	Design Features - landscape, flooding and ecology	36			
6	Review	ing and Testing the Consultation Scheme - Construction, Logistics & Utilities .	39			
	6.1	Introduction	39			

Lower Thames Crossing Review of Statutory Consultation Documents



	6.2	Construction arrangements and methods	39		
	6.3	Construction compounds	39		
	6.4	Land take	40		
	6.5	Construction logistics	40		
	6.6	Construction phase: materials sourcing, employment and accommodation	41		
	6.7	Utilities	41		
	6.8	Treatment of northern tunnel portal	42		
	6.9	Recommendations	43		
7	Health	and Environmental Impacts – Review of the PEIR	44		
	7.1	Introduction	44		
	7.2	Assessment of Health Impacts	44		
	7.3	PEIR-stage Environmental Assessment Methodology	46		
	7.4	Approach to Mitigation	46		
	7.5	Environmental impacts of Construction and the CoCP	47		
	7.6	Summary of review of PEIR environmental chapters	47		
8	The DC	CO Process and Adequacy of Consultation	52		
	8.1	Introduction	52		
	8.2	DCO process	52		
	8.3	Adequacy of consultation	55		
9	Recommendations and Next Steps				
	9.1	Recommendations	57		
	9.2	Next Steps	57		
	9.3	Potential Effects on Council Operations	57		

Appendices

Appendix A – Review of LTC PEIR



Executive Summary

Introduction

- Highways England's (HE) latest proposals for the Lower Thames Crossing (LTC) were published for formal consultation on 10 October 2018. The consultation period closes on 20 December 2018. The Consultation Scheme comprises:
 - a bored tunnel crossing under the River Thames east of Gravesend and Tilbury;
 - a new motorway north of the river which will join the M25 between junctions 29 and 30;
 - a new road south of the river which will join the A2 east of Gravesend;
 - a new Rest and Services Area (RaSA) at the Tilbury Junction (East Tilbury);
 - new structures and changes to existing ones (including bridges, buildings, tunnel entrances, viaducts, and utilities such as electricity pylons) along the length of the new road;
 - Junctions, proposed at the following locations:
 - a new junction with the A2 to the east of Gravesend;
 - a new junction east of Tilbury (to access the proposed RaSA);
 - a modified junction with the A13/A1089 in Thurrock;
 - a new junction with north-facing slip roads on the M25 between junctions 29 and 30.
- 2. HE proposes that the scheme would include a 'free-flow charging system, where drivers pay remotely, similar to that at the Dartford Crossing'.
- 3. If granted consent, HE envisages that construction of the scheme would commence in 2021 with an opening year of 2027.
- 4. Consent for the project is being sought under the Planning Act 2008 (PA 2008) and, if approved, a Development Consent Order (DCO) will be granted to construct and operate the project. Under this consent process, HE has a duty to consult, among others, local authorities and the local community about the emerging proposals prior to the submission of the DCO application. HE also has a duty to take account of the responses to consultation as it develops the Consultation Scheme further before submitting the DCO application.
- 5. This report has been prepared for Thurrock Council to provide a review of the Consultation Scheme and related statutory consultation documents. Its purpose is to identify areas of concern, potentially significant issues and suggest areas of further work required by HE, in order to assist the Council in preparing its response to the LTC statutory consultation exercise.



6. Overall, the Council has been actively engaging with Highways England however, based upon the consultation material available, the Consultation Scheme proposals appear contrary to important national and strategic policy tests. Due to deficiencies in the available information, particularly on the option appraisal and likely impacts, it is recommended that the Council should reserve an entitlement to supplement or modify its consultation response in light of additional information which is likely to be forthcoming.

Consultation materials

7. Some 42 separate items have been presented by HE as part of this formal consultation exercise. These include the 'Case for the Project', the 'Approach to Design, Construction and Operation', and the 'Preliminary Environmental Information Report'. The latter is one of the key documents in the consultation exercise as it provides preliminary environmental information on the Consultation Scheme so that consultees are able to develop an informed view of its likely significant environmental effects.

Review process

- 8. The review of the consultation materials seeks to 'test' the consultation scheme's performance in the following areas:
 - National and strategic policy the performance of the Consultation Scheme against national and strategic policies as well as HE's scheme objectives;
 - Design elements the performance of specific design elements of the Consultation Scheme tested against provision in the emerging Local Plan and wider aspirations for growth in Thurrock and the South Essex Region;
 - HE's proposals and assumptions made for construction phase logistics and utilities diversions;
 - Health and environmental effects as reported in the PEIR;
 - DCO process and adequacy of consultation.
- 9. This report concludes with recommendations for next steps in the engagement process with the HE team and the Planning Inspectorate.

Review findings

- 10. On the basis of the consultation information provided, including the information set out in the Preliminary Environmental Information Report (PEIR), the following conclusions and recommendations to HE are presented in this report:
 - The Consultation Scheme does not meet several of the national and HE's strategic policy tests and scheme objectives, particularly relating to option testing, the delivery of economic growth and achieving sustainable local growth (chapters 4 and 5);
 - ii. The Consultation Scheme does not make provision for, and is inconsistent with, the housing and development potential for Thurrock and the aspirations for the



Borough and for the wider South Essex area as set out in the emerging Local Plan (chapters 3 and 5);

- iii. There are specific design elements of the Consultation Scheme (chapter 5) which require modification and/or further consideration by HE in order to contribute to meeting the Government's and LTC's policy and scheme objectives. These are:
 - a. Re-instatement of the Tilbury Link Road into the Consultation Scheme:
 - b. Options for alternatives sites inside and outside the Borough for the proposed Rest and Services Area (RaSA) proposed in East Tilbury;
 - c. Reconfiguration of the A13 connections: Orsett Cock junction, A13 widening works and Manor Way junction, and the alignment of Rectory Road;
 - d. Alternative design options for the treatment of the crossing through the Mardyke Valley to reduce potential adverse environmental effects;
 - e. Alternative design options for the treatment of the viaduct over the Tilbury Loop Line to reduce potential adverse environmental effects;
 - f. Consideration and assessment of suitable alternative locations for the Traveller site at Gammon Field which will be affected by the LTC;
 - g. Proposed physical design mitigation to address potential adverse effects on the Borough's residents eg bunds, cut and cover tunnels or lowering vertical alignment particularly where it is close to residential areas.
- 11. It is considered that the information contained in the consultation materials and the consultation undertaken with HE to date do not satisfactorily explain the options tested which give rise to the configuration of the Consultation Scheme (chapter 5). The traffic modelling output available as part of the consultation materials does not include the results of any option testing and has insufficient detail to understand the impacts of the Consultation Scheme on the local networks as well as residents, businesses, open countryside and designated environmental areas in the Borough.
- 12. Health and Environmental effects: in relation to the information presented in the PEIR, there are significant information gaps and potential under reporting of potential impacts, such that the effects of the scheme have not been and cannot be properly considered. Further engagement is required, particularly in relation to the assessment of health impacts (chapter 7).
- 13. Construction effects: whilst it is acknowledged that the information relating to the construction phase and the proposed off-site and on-site enabling works are still at an early stage, it is recommended that the Council actively engages with the HE design team to ensure that the areas of potential concern, highlighted in this report, can be appropriately addressed by the team as the scheme design and assessment work progresses. Areas for further engagement are listed in the report (chapter 6).
- 14. DCO process and EIA scoping: it is considered that the recent changes to the application boundary and the scheme made since the EIA Scoping Opinion was issued are likely to give rise to new or altered likely significant environmental effects. It is recommended that the Consultation Scheme should undergo a further scoping exercise to ensure that all potential likely significant environmental effects are



- identified and that any Scoping Opinion will reflect the scheme for which consent is being sought (chapter 8).
- 15. The nature of the DCO process is to encourage close and meaningful engagement with the promoter as the design proceeds. A programme of engagement with HE is suggested (chapter 9) as one of the next steps in the process, which should cover the following key areas:
 - Emerging Local Plan and delivering growth;
 - Option testing/traffic modelling;
 - Treatment of northern portal;
 - Specific aspects including: Tilbury Link Road, Junctions, Motorway Rest Area, passive provision for potential future development;
 - Health and environmental impacts;
 - Construction phase works and effects, including off- and on-site enabling works, and related mitigation (including the Code of Construction Practice); and
 - Securing local benefits.

-0-



Acronyms and Abbreviations

AADT Annual Average Daily Traffic

ASELA The Association of South Essex Local Authorities

AQMA Air Quality Management Area

CEMP Construction Environmental Management Plan

COCP Code of Construction Practice

CRTN Calculation of Road Traffic Noise

CTMP Construction Travel Management Plan

DCO Development Consent Order

DMRB Design Manual for Roads and Bridges

EIA Environmental Impact Assessment

ES Environmental Statement

FRA Flood Risk Assessment

HE Highways England

HIA Health Impact Assessment

IAQM Institute of Air Quality Management

IEMA Institute of Environmental Management and Assessment

JSP Joint Strategic Plan

LOAEL Lowest observed adverse effect level (noise criterion)

LTC Lower Thames Crossing

LVIA Landscape and Visual Impact Assessment

LWS Local Wildlife Site

MHCLG Ministry of Housing, Communities and Local Government

NNNPS National Networks National Policy Statement

NPPF National Planning Policy Framework

OHL Overhead Line

PA 2008 Planning Act 2008

Lower Thames Crossing Review of Statutory Consultation Documents



PEI Preliminary Environmental Information

PEIR Preliminary Environmental Information Report

PINS Planning Inspectorate

PRoW Public Right of Way

RaSA Rest and Service Area

RIS Road Investment Strategy

SHMA Strategic Housing Market Assessment

SOAEL significant observed adverse effect level (noise criterion)

SRN Strategic Road Network

TBM Tunnel Boring Machine

WFD Water Framework Directive

WHO World Health Organisation



1 Introduction

1.1 Overview

- 1.1.1 Highways England's (HE) latest proposals for the Lower Thames Crossing (LTC) were published for formal consultation on 10 October 2018. The consultation period closes on 20 December 2018. The Consultation Scheme comprises:
 - a bored tunnel crossing under the River Thames east of Gravesend and Tilbury (Location C);
 - a new motorway north of the river which will join the M25 between junctions 29 and 30 (Route 3); and
 - a new road south of the river which will join the A2 east of Gravesend (the Western Southern Link).
- 1.1.2 As the LTC is classified as a Nationally Significant Infrastructure Project, consent for the project will be sought under the Planning Act 2008 (PA 2008). This means that the Planning Inspectorate will consider the application and make a recommendation to the Secretary of State for Transport. If approved, a Development Consent Order (DCO) will be granted to construct and operate the project.
- 1.1.3 Under the PA 2008 DCO application process, HE has a duty to consult, among others, local authorities and the local community about the emerging proposals in the period prior to the submission of the DCO application. HE also has a duty to take account of the responses to consultation as it develops the Consultation Scheme further before submitting the DCO application.

1.2 Purpose of this report

- 1.2.1 This report has been prepared for Thurrock Council (the 'Council') to provide a review of the LTC Consultation Scheme and related statutory consultation documents published by HE on 10 October 2018. The purpose of both the review and this report is to highlight potentially significant issues and assist the Council in preparing its response to the LTC statutory consultation.
- 1.2.2 The review seeks to identify those areas which are of concern to the Council as a statutory consultee and any potential deficiencies within the Consultation Scheme and related materials as presented by HE. It is based on an assessment of the October 2018 consultation material and is therefore subject to change as the LTC design and assessment progresses. This report has been prepared by an experienced consultant team supplemented by comments from Council officers, as appropriate.

1.3 Review findings and the Council's position

1.3.1 On the basis of the consultation information provided, including the information set out in the Preliminary Environmental Information Report (PEIR), the following conclusions and recommendations are presented in this report:



- a. The Consultation Scheme does not meet several of the national and HE's strategic policy tests and scheme objectives, particularly relating to option testing, the delivery of economic growth and achieving sustainable local growth (see chapters 4 and 5);
- b. The Consultation Scheme does not make provision for, and is inconsistent with, the housing and development potential for Thurrock and the aspirations for the Borough and for the wider South Essex area as set out in the emerging Local Plan (see chapters 3 and 5);
- c. There are specific design elements of the Consultation Scheme which require modification and/or further consideration by HE in order to contribute to meeting the Government's and LTC's policy and scheme objectives (see chapter 5). These are:
 - i. Re-instatement of the Tilbury Link Road into the Consultation Scheme:
 - ii. Options for alternatives sites inside and outside the Borough for the proposed Rest and Services Area (RaSA) proposed in East Tilbury;
 - iii. Reconfiguration of the A13 connections: Orsett Cock junction, A13 widening works and Manor Way junction, and the alignment of Rectory Road;
 - iv. Alternative design options for the treatment of the crossing through the Mardyke Valley to reduce potential adverse environmental effects;
 - v. Alternative design options for the treatment of the viaduct over the Tilbury Loop Line to reduce potential adverse environmental effects;
 - vi. Consideration and assessment of suitable alternative locations for the Traveller site at Gammon Field which will be affected by the LTC;
 - vii. Proposed physical design mitigation to address potential adverse effects on the Borough's residents eg bunds, cut and cover tunnels or lowering vertical alignment particularly where it is close to residential areas.
- d. It is considered that the information contained in the consultation materials and the consultation undertaken with HE to date do not satisfactorily explain the options tested which give rise to the configuration of the Consultation Scheme (see chapter 5). The traffic modelling output available as part of the consultation materials does not include the results of any option testing and has insufficient detail to understand the impacts of the Consultation Scheme on the local networks as well as residents, businesses, open countryside and designated environmental areas in the Borough.
- e. Specific comments relating to potential effects of the Consultation Scheme and the DCO (and EIA) process are:
 - i. Health and Environmental effects: in relation to the information presented in the PEIR, there are significant information gaps and



potential under reporting of potential impacts, such that the effects of the scheme have not been and cannot be properly considered. Further engagement is required, particularly in relation to the assessment of health impacts (see chapter 7);

- ii. Construction effects: whilst it is acknowledged that the information relating to the construction phase and the proposed off-site and onsite enabling works are still at an early stage, it is recommended that the Council actively engages with the HE design team to ensure that the areas of potential concern, highlighted in this report, can be appropriately addressed by the team as the scheme design and assessment work progresses (see chapter 6);
- iii. DCO process and EIA scoping: it is considered that the recent changes to the application boundary and the scheme made since the EIA Scoping Opinion was issued are likely to give rise to new or altered likely significant environmental effects. It is recommended that the Consultation Scheme should undergo a further scoping exercise to ensure that all potential likely significant environmental effects are identified and that any Scoping Opinion will reflect the scheme for which consent is being sought (see chapter 8).
- 1.3.2 The nature of the DCO process is to encourage close and meaningful engagement with the promoter as the design proceeds. A programme of engagement with HE is suggested (see chapter 9) as one of the next steps in the process, which should cover the following key areas:
 - Emerging Local Plan and delivering growth;
 - Option testing/traffic modelling;
 - Treatment of northern portal;
 - Specific aspects including: Tilbury Link Road, Junctions, Motorway Rest Area, passive provision for potential future development;
 - Health and environmental impacts;
 - Construction phase works and effects, including off- and on-site enabling works, and related mitigation (including the Code of Construction Practice);
 and
 - Securing local benefits.

1.4 Report structure

1.4.1 This report is structured as follows:

Part 1 - The Consultation Scheme

 Chapter 2 describes the Consultation Scheme, lists the material which HE is consulting upon and sets out the indicative programme for the project;



Part 2 - Strategic Context

 Chapter 3 describes the strategic importance of Thurrock and the south Essex region, providing the development planning context in which the LTC will be set;

Part 3 – The Policy Context and Compliance

 Chapter 4 sets out the LTC's policy context and scheme objectives and considers how the Consultation Scheme performs against the relevant national and strategic policies and objectives;

Part 4 – Reviewing and Testing the Consultation Scheme

- Chapter 5 considers the specific design elements proposed for the Consultation Scheme and how these perform against policy and objectives as well as the development planning context set out in Chapter 3;
- Chapter 6 considers the approach to construction, logistics and utility diversions required for the Consultation Scheme;
- Chapter 7 provides a review of the information contained in the PEIR;
- Chapter 8 examines the DCO process and the adequacy of consultation;

Part 5 - Recommendations and Next Steps

 Chapter 9 sets out the recommendations and suggested next steps for further engagement with the HE design team.



2 The Consultation Scheme

2.1 The Lower Thames Crossing Consultation Scheme

- 2.1.1 Non-statutory public consultation was undertaken in 2013, 2014, and in 2016 on the route options. Following the announcement of the Preferred Route in 2017, HE has undertaken further work to prepare the Consultation Scheme upon which it is now consulting. Details of the Consultation Scheme can be found at the following link: https://highwaysengland.co.uk/lower-thames-crossing-home/.
- 2.1.2 As described in the LTC consultation material (PEI Summary), the Consultation Scheme comprises:
 - approximately 14.5 miles (23km) of new motorway connecting to the existing road network from the A2/M2 to the M25;
 - two 2.5-mile (4km) tunnels, one southbound and one northbound;
 - three lanes in both directions with a maximum speed limit of 70mph;
 - improvements to the M25, A2 and A13, where the Lower Thames Crossing connects to the road network;
 - a new Rest and Services Area (RaSA) at the Tilbury Junction (East Tilbury);
 - new structures and changes to existing ones (including bridges, buildings, tunnel entrances, viaducts, and utilities such as electricity pylons) along the length of the new road; and
 - a free-flow charging system, where drivers pay remotely, similar to that at the Dartford Crossing.
- 2.1.3 Junctions are proposed at the following locations:
 - a new junction with the A2 to the east of Gravesend;
 - a new junction east of Tilbury (to access the proposed RaSA);
 - a modified junction with the A13/A1089 in Thurrock;
 - a new junction with north-facing slip roads on the M25 between junctions 29 and 30.
- 2.1.4 The consultation material continues, stating that '...the main road between the A2 and the M25 would be 3 lanes in both directions, using technology for lane control and variable speed limits. There would be no hard shoulders but there would be hard strips, motorway vehicle restrictions, emergency refuge areas and a rest and service area. Modern safety measures and construction standards will be used with technology to manage traffic and provide better information to drivers:
 - variable message signs on gantries to display travel information, hazard warnings and both advisory and mandatory signage to drivers;



- CCTV cameras to manage and investigate incidents, monitor onsite activities, protect assets, gauge network usage and prevent and detect crime;
- above ground traffic detectors to control automatic traffic management systems (like variable speed limits) and to collect data on traffic flows;
- Existing side roads affected by the route will be reconnected to ensure that existing communities and public rights of way remain connected. In most locations, the affected side roads would go over the new route' (Section 2, Preliminary Environmental Information Summary).

2.2 Consultation materials

- 2.2.1 The documents which comprise HE's consultation can be viewed and downloaded at this link: https://highwaysengland.citizenspace.com/ltc/consultation/. The material available at this link is as follows:
 - 1. Your Guide to Consultation
 - 2. Consultation Response form
 - 3. Information leaflet
 - 4. Consultation events leaflet
 - 5. Case for the Project
 - 6. Approach to Design, Construction and Operation
 - 7. Preliminary Environmental Information Summary
 - 8. Preliminary Environmental Information Report
 - 9. Preliminary Environmental Information Report Appendices
 - Preliminary Environmental Information Report Figures Chapter 2 Project Description
 - Preliminary Environmental Information Report Figures Chapter 6 Air Quality
 - 12. Preliminary Environmental Information Report Figures Chapter 7 Cultural Heritage
 - 13. Preliminary Environmental Information Report Figures Chapter 8 Landscape
 - 14. Preliminary Environmental Information Report Figures Chapter 9
 Terrestrial Biodiversity
 - Preliminary Environmental Information Report Figures Chapter 11 Geology and Soils
 - 16. Preliminary Environmental Information Report Figures Chapter 12 Materials
 - 17. Preliminary Environmental Information Report Figures Chapter 10 Marine Biodiversity
 - 18. Preliminary Environmental Information Report Figures Chapter 13 Noise and Vibration
 - 19. Preliminary Environmental Information Report Figures Chapter 14 People and Communities
 - 20. Preliminary Environmental Information Report Figures Chapter 15 Road Drainage and Water Environment
 - 21. Map Environmental Constraints
 - 22. 2017 Environmental Impact Assessment Scoping Report
 - 23. 2017 Environmental Impact Assessment Scoping Report Appendices
 - 24. Environmental Impact Assessment Scoping Report Appendices A G
 - 25. Environmental Impact Assessment Scoping Report Appendix F (PART 1)



- 26. Environmental Impact Assessment Scoping Report Appendix F (PART 2)
- 27. 2017 Environmental Impact Assessment Scoping Opinion
- 28. Traffic Forecasts Non-Technical Summary
- 29. Traffic Forecasting Report
- 30. Traffic Forecasting Report Appendix
- 31. Map Book 1 General Arrangements
- 32. Map Book 2 Land Use Plans
- 33. Map Book 3 Engineering Plans
- 34. Map General Arrangement of Whole Scheme
- 35. Map Large Scale General Arrangements
- 36. Map Land Use Plan
- 37. Your Property and Blight
- 38. Your Property and Compulsory Purchase
- 39. Your Property and Discretionary Purchase
- 40. Statement of Community Consultation (SoCC)
- 41. Section 47 Notice
- 42. Section 48 Notice

Preliminary Environmental Information Report (PEIR)

- 2.2.2 One of the key documents in the review exercise has been the Preliminary Environmental Information Report (PEIR). The purpose of this is for the applicant [HE] to provide preliminary information on the Consultation Scheme so that consultees are able to develop an informed view of its likely significant environmental effects. Regulation 12(2) of the Infrastructure Planning (Environmental Impact Assessment) Regulations 2017 (EIA Regulations) defines preliminary environmental information as "information referred to in regulation 14(2) which:
 - a. has been compiled by the applicant; and
 - b. is reasonably required for the consultation bodies to develop an informed view of the likely significant environmental effects of the development (and of any associated development)."
- 2.2.3 Further details on the intended purpose and contents of a PEIR are provided in Planning Inspectorate Advice Note 7: *EIA: Process, Preliminary Environmental Information, and Environmental Statements.*
- 2.2.4 Chapter 7 and Appendix A provide a review of the information contained in the PEIR.



2.3 Project programme

2.3.1 The consultation materials set out the indicative timetable for the LTC, set out in Table 2.1.

Table 2.1: indicative timetable for LTC

Stage	Indicative timetable
Development Consent Order application submitted	2019
Examination	2020
Consent (if granted)	2021
Construction phase	2021 onwards
Opening year	2027



3 The Strategic Importance of Thurrock and the South Essex Region

3.1 Introduction

- 3.1.1 Thurrock Council's adopted Core Strategy sets out, as an objective the delivery of 18,300 homes¹ and 21,000 jobs in the period between 2009-26. Thurrock's Economic Growth Strategy (2016) identifies five key components as being necessary to deliver employment and broader economic growth in the borough, namely:
 - Strategic employment sites;
 - Business spaces and premises;
 - Quality access infrastructure, including road and rail linkages that facilitate effective movement of goods and people;
 - Refreshed town centres; and
 - Housing.
- 3.1.2 The Consultation Scheme has direct impacts on three of these key components in terms of:
 - prejudicing the delivery of strategic employment sites (see para 3.2.6 et seq);
 - compromising the ability to meet the need for new housing in Thurrock and the wider sub region in a sustainable manner (see para 3.3.12 et seq); and
 - not providing the quality of access infrastructure needed in Thurrock to support these economic ambitions (for example, see section 5.3 relating to the removal of the Tilbury Link Road from the LTC scheme).
- 3.1.3 As a consequence, Thurrock's economy will continue to underperform and the aspirations for new necessary housing and improvements to its town centres will not be realised; nor will the market conditions necessary to viably deliver the quality of business space and premises envisaged.
- 3.1.4 In February 2014, the Council made the decision to bring forward a new Local Plan, the reasons for this being:
 - 'The need for a more up-to-date statutory planning framework to coordinate the delivery of the Council's ambitious growth strategy for Thurrock
 - The revocation of the East of England Plan and the requirement for local planning authorities to undertake a fresh assessment of their future development needs

¹ CSTP1 Strategic Housing Provision



- The need for the Council to identify a deliverable five-year housing land supply and bring forward more sites for development to support economic growth
- A need to consider the possible impacts of a decision by Government on the route and location of the proposed Lower Thames Crossing'
- 3.1.5 Supporting housing delivery and economic growth in Thurrock are central pillars of this emerging plan; and the scale of that growth represents a step-change in Thurrock's ambitions. The South Essex Strategic Housing Market Assessment (SHMA, 2017) which identified an objectively assessed housing need of 1,381 dwellings per annum; this represents over a third of identified needs across the whole South Essex housing market area. This includes a significant upward adjustment of 307 dwellings per annum to support economic growth in the Borough and underlines how the growth ambitions for Thurrock's economy are interlinked with housing growth.
- 3.1.6 However, progress on this new Local Plan has already been significantly delayed by the uncertainty created by the LTC, particularly given the changes in terms of the land affected directly by the route, the alterations in alignment and removal of junctions on the route. This places the Council at risk of failing to meet the requirements of the NPPF in terms of not having a five-year housing land supply and failing the new delivery test. The latter point is already confirmed by MHCLG and underscores the impact the LTC has already had on Thurrock's ability to meet housing needs, even in the short term. In the absence of an adopted up-to-date plan, this places Thurrock at risk of being unable to resist applications for unplanned development in unsustainable locations
- 3.1.7 In addition to the new Local Plan, Thurrock also forms part of the Association of South Essex Local Authorities (ASELA) which has committed to bringing forward a Joint Strategic Plan (JSP) to cover the period to 2038; the first round of consultation on the JSP is planned for spring 2019. While the JSP will not allocate specific sites and these will be brought forward through the new Local Plan, it will identify a range of broad strategic locations and priorities for new development and infrastructure delivery. However, the scale of growth to be allocated to Thurrock through the JSP is closely influenced by the extent which the LTC supports rather than prejudices those strategic locations.

3.2 Thurrock's economy and the role of the LTC

3.2.1 The Thurrock economy is worth £2.9 billion² and the Council is committed to growing this and closing the relative underperformance, in productivity terms, against the rest of South Essex. Within the wider South Essex economy, the Borough is an important driver in the retail and warehousing, and transport and logistics sectors, which are highlighted as key growth sectors going forward. Transport and logistics growth is driven by the key ports of Tilbury, Purfleet and London Gateway. The Port of Tilbury is identified in Core Strategy Policy CSSP2 as part of the Tilbury key strategic economic hub; realising the potential beneficial effects the LTC could have on the Port is therefore a critical consideration.

² South Essex Economic Development Needs Assessment (2017) Table 5



- 3.2.2 Development plan policy gives explicit support to the expanded role of Tilbury. Core Strategy Policy CSTP17 (Strategic freight movement and access to ports) enshrines the Council's support for the logistics and freight sectors including "...facilitating a shift to rail freight and freight carried on the River Thames ... [by] promoting the use of rail and water borne freight facilities by supporting the development of appropriate infrastructure".
- 3.2.3 The significance of the alignment of the LTC and the junctions on the Council's wider portfolio of employment sites is captured in the Economic Development Needs Assessment (2017). As well as providing an alternative strategic road link for existing and allocated sites to connect into, there is potential for the LTC to allow additional future employment sites along the new road; but that "...in order to realise this opportunity the appropriate local junctions and connections must be provided so that existing and new sites can access the network, without which the positive influence of this new road infrastructure will be severely limited"³.
- 3.2.4 The Needs Assessment's review of employment sites⁴, particularly in relation to the Port of Tilbury, confirms that investment is needed to improve the stock quality, including sites at:
 - Thames Industrial Estate (14.4ha): this is identified as requiring significant intervention to attract new employment occupiers; and
 - Thurrock Park (21.4ha); this is noted to have vacancies within the site which might require medium- to long-term support to address to ensure that the site is fulfilling its potential for B8 (warehousing and distribution) port-related activities.
- 3.2.5 Beyond port-related activities, an important part of the Council's ambitions is to diversify the economy so that it is less dependent on a relatively narrow range of sectors, without compromising growth within those core sectors of transport and logistics and retail and warehousing. For this to be realised, the Council's ambitions are focused on increasing the supply of viable economic development land. This is not achieved by the Consultation Scheme.

Effects of the Consultation Scheme

- 3.2.6 The Consultation Scheme does not provide appropriate local junctions and connections at strategic locations in the Borough that capitalise on local areas of significant employment growth. The lack of provision of the Tilbury Link Road is an example where, rather than creating additional opportunities, the effect is to sterilise development land and reduce the potential for growth. This is discussed in greater detail in section 5.3 below.
- 3.2.7 The consequence of this missed opportunity to invest will be that the Council's ability to grow and diversify its economy will not be supported by the Consultation Scheme and the higher-skilled and higher-wage sectors which currently do not play a major role in its economy will continue to locate elsewhere in South Essex and the wider South East.

³ Para. 9.67

⁴ Table 35



3.3 Supporting housing growth in the Borough

- 3.3.1 Based on the South Essex Strategic Housing Market Assessment (SHMA, 2017), an objectively assessed housing need of 1,381 dwellings per annum is identified; this represents over a third of identified needs across the whole HMA⁵. This includes a significant upward adjustment of 307 dwellings per annum to support economic growth in the Borough. The Government's recently published standard method for assessing local housing need⁶ confirms a requirement for the Borough of 1,023 dwellings per annum. The NPPF confirms that this is the minimum number of homes.
- 3.3.2 The forecast housing need in the Borough accounts for more than a quarter of housing growth across the wider South Essex⁷ area. The Borough's strategic location straddling the two travel-to-work areas of London and Southend confirms how this forecast housing growth is needed to support not only the growth of the Borough's economy but also the wider South Essex and London economies.
- 3.3.3 The adopted Core Strategy identifies the Thurrock Urban Area⁸ as 'the main focus for growth for new housing, employment and associated development'⁹ and for the period to 2021, Policy CSSP1 allocates modest growth at Chadwell St Mary (390 homes) and a portion of 580 homes at East Tilbury. However, to support the significantly higher level of growth required by the NPPF and in the context of limited supply of allocated land, the Council is aware that the emerging development plan must allocate substantial land for housing.
- In principle, the LTC presents, along its route, an opportunity to support and enable growth in sustainable locations, particularly in East Tilbury, Chadwell St Mary and South Ockendon that have come forward from the recent call for sites. However, this is premised on the appropriate alignment of the LTC and, critically, access. The Consultation Scheme does not accommodate this and instead severely limits the scale of potential housing growth that could be delivered.
- 3.3.5 These figures of potential homes affected by the LTC are estimates and can only be estimates because of the lack of uncertainty over the detail of the LTC. Certainty and detail is critical for Thurrock to be able to undertake the necessary work to understand the exact implications for these key locations. For this reason, engagement with Highways England on potential improvements to the route is essential to not only ensure that Thurrock's new Local Plan complies with the NPPF's requirement that is should be positively prepared, but also so that Thurrock's role in the wider JSP is not fundamentally changed by it moving from potentially helping other South Essex authorities meet their housing needs but instead needing to export housing to elsewhere.

⁵ Comprising Basildon Borough, Castle Point District, Rochford District, Southend-on-Sea Borough and Thurrock

⁶ Planning Practice Guidance Reference ID: 2a-002-20180913

⁷ Calculated against either the SHMA 2017 (South Essex HMA comprises Basildon, Castle Point, Rochford, Southend-on-Sea, Thurrock) or using the Government's standard method set out in the PPG for the Association of South Essex Local Authorities (ASELA) which comprises all the HMA authorities and Brentwood Borough.

⁸ Includes Chadwell St Mary

⁹ Para. 5.98



East Tilbury

- 3.3.6 Delivering growth at East Tilbury is particularly important because of the potential that this growth has to support wider regeneration to overcome severance issues and improve access to shopping, services and key community uses, including a secondary school. However, providing these uses, some of which are very space hungry, requires land but the supply of land is more constrained by the alignment and design of the Consultation Scheme.
- 3.3.7 This is particularly important at East Tilbury, where the current configuration of the Consultation Scheme means that while it may be possible to accommodate some additional housing, it will not be of the critical scale to fund the infrastructure improvements necessary to meet the Council's aspirations to improve the range of services within the existing town as well enhance connectivity for existing residents. East Tilbury is physically separated from the Borough's main urban area by the Green Belt and suffers from severance issues arising from traffic delays at the existing level crossing. This means that for East Tilbury to be a sustainable location for growth, supporting social infrastructure, including education, must be provided as part of the expansion of East Tilbury; but to achieve this, there is a critical mass of development required. The alternative is that connectivity improvements will be required to link the settlement with existing social infrastructure provision outside East Tilbury; a solution which is complicated by the need for growth at East Tilbury to address the existing severance issues imposed by the railway level crossing which is currently closed for 40 minutes in every hour.
- 3.3.8 The Consultation Scheme supports neither solution in that it reduces the developable area to primarily the west of the existing settlement so that the scale of potential growth will not be sufficient to fund the linkage improvements either within or to East Tilbury, nor will be it be possible, because of this lack of critical mass, to provide the social infrastructure needed to regenerate the existing and relatively isolated settlement and support existing and new residents' needs. The provision of an access to the Consultation Scheme at Tilbury, with appropriate traffic management to prevent rat-running in the event of congestion on the LTC, would go some way to mitigate these impacts.

Chadwell St Mary

3.3.9 The expansion of Chadwell St Mary is focused to the east of the existing settlement. The alignment of the Consultation Scheme reduces the scale of potential housing growth. More significantly though, growth may be dependent on improved strategic transport links to mitigate the impact on the local road network within Chadwell St Mary. For development to fund such a link, it will require a critical mass which is unlikely to be possible with the proposed alignment of the Consultation Scheme; in these circumstances, for the scheme to fulfil its economic objective of supporting sustainable local development the provision of significantly improved access (for example a bridge over the railway line) will be essential to alleviate pressure on the local road network, including the A13.

South Ockendon

3.3.10 South Ockendon has the potential to accommodate a large-scale urban extension comprising an interlinked network of garden villages to the north and east of the



existing urban area. With sufficient scale comes the opportunity to advance a strategic transport solution (road and rail) for the town. It could also support the regeneration of the urban area, including additional community facilities. An access onto the Consultation Scheme, to the north of South Ockendon, would potentially support this potential future housing growth as well as allowing relocation sites for non-conforming existing employment sites which currently do not have direct access onto the strategic road network.

South Essex

3.3.11 In addition to Thurrock's needs, housing growth must be viewed in the wider South Essex context. Thurrock, together with Basildon, Brentwood, Castle Point, Rochford and Southend councils and Essex County Council (ASELA¹⁰), are preparing a Joint Strategic Plan. The scale and distribution of housing growth is a critical consideration across South Essex. In the same way that Thurrock is constrained, so too is the rest of South Essex and in many cases, these constraints are more severe such that there may be the expectation that Thurrock might be able to accommodate housing needs from other parts of South Essex. Because the Consultation Scheme means that Thurrock potentially cannot meet its own requirements, it follows that it can no longer play a role in assisting with the wider growth objectives for South Essex and instead would become a net exporter of housing needs. Without refinement, the proposal is contrary to ASELA's memorandum of understanding which identifies transforming transport connectivity and opening-up spaces for housing and businesses amongst its aims.

Effects of the Consultation Scheme

- 3.3.12 The forecast housing need in the Borough accounts for more than a quarter of housing growth across the wider South Essex¹¹ area which reflects the Borough's strategic location between London and Southend and the need to support not only the growth of the Borough's economy but also the wider South Essex and London economies.
- 3.3.13 The adopted Core Strategy identifies the Thurrock Urban Area¹² as 'the main focus for growth for new housing, employment and associated development'¹³. However, to support the significantly higher level of growth required by the NPPF and in the context of limited supply of allocated land, the Council is aware that the emerging development plan must allocate substantial land for housing.
- 3.3.14 The Borough is highly constrained with locations for housing growth requiring green belt release and the emerging plan is balancing these constraints in order to identify sufficient housing land in sustainable locations to be able to meet local

¹⁰ The focus of ASELA is: "on the strategic opportunities, regardless of individual local authority boundaries for the South Essex Economic Corridor to influence and secure the strategic areas that will help our individual areas to flourish and realise their full economic and social potential."

¹¹ Calculated against either the SHMA 2017 (South Essex HMA comprises Basildon, Castle Point, Rochford, Southend-on-Sea, Thurrock) or using the Government's standard method set out in the PPG for the Association of South Essex Local Authorities (ASELA) which comprises all the HMA authorities and Brentwood Borough.

¹² Includes Chadwell St Mary

¹³ Para. 5.98



housing need. Jeopardising the potential for development at South Ockendon, Chadwell St Mary and East Tilbury, through the Consultation Scheme, could significantly affect the Council's ability to allocate sufficient housing in locations that meet local priorities including the support for economic growth.

3.3.15 In principle, the LTC presents a huge opportunity to support and enable this growth in sustainable locations, particularly in East Tilbury, Chadwell St Mary and South Ockendon. However, this is premised on the appropriate alignment of the LTC and, critically, access into these new and growing communities. The Consultation Scheme does not accommodate this and instead severely limits the scale of sustainable housing growth to meet the substantial development needs that could be delivered.

3.4 Indirect Effects

- 3.4.1 In addition to the direct effects of the Consultation Scheme, consideration should be given to any indirect effects which the scheme may have on the Borough's economic growth strategy. These might include:
 - Housing and job growth needed to fund/support town centre regeneration;
 - Improvement in employment market conditions needed to improve rental/yield returns on non-B8 development – only possible with longer term improvement of workforce (improvement in quality of housing supply/skills agenda); and
 - The attractiveness of the Borough as a place to live and work.

3.5 Environmental impacts

Greengrid policy

- 3.5.1 The Consultation Scheme risks prejudicing the delivery of a sustainable Greengrid (Core Strategy Policy CSSP5). This strategic spatial policy is related to seven strategic environment policies (CSTP18-24 Green Infrastructure, Biodiversity, Open Space, Productive Land, Thurrock Design, Thurrock Character and Distinctiveness and Heritage Assets and the Historic Environment).
- 3.5.2 The Greengrid Strategy is premised on the principle 'that improved green access links between green assets is key to maximising the benefits derived from green assets for residents, workers and visitors'¹⁴. The proposed alignment crosses through five of the eight Greengrid Improvement Zones¹⁵. Within these zones, the policy requirement is to 'ensure that the location, planning, design and ongoing management of sites is appropriate, and that opportunities are sought to make best use of land and green infrastructure assets in delivering ecosystem services'.
- 3.5.3 Policy CSSP5 states that development will not be permitted which compromises the integrity of green and historic assets or the overall Green Infrastructure network and that developer contributions will be used to facilitate improvements to the quality, use and provision of multi-functional green assets and linkages. As set out in section 5.8 below, the Consultation Scheme provides only one green

_

¹⁴ Para. 4.34

¹⁵ CSSP5.2 i. Aveley and South Ockendon, ii. Mardyke Valley, v. North Grays and Chadwell St Mary, vi. Grays Riverside/Tilbury and vii. East Thurrock/Rural Riverside



bridge in the Borough (Green Lane) for which there is little detail. Without improvement in provision, the scheme is in contravention of the development plan.

PEIR

3.5.4 A review of the PEIR, which has been prepared for this consultation exercise, has been undertaken and the findings are discussed in chapter 7. This considers the potential environmental effects of the Consultation Scheme on the local environment and the performance of the scheme against policy objectives.



4 National and Strategic Policy Context and LTC Scheme Objectives

4.1 Introduction

4.1.1 It is important to consider the performance of the Consultation Scheme against national and strategic policies as well as the scheme objectives. This chapter considers this context and sets out the 'tests' against which the Consultation Scheme has been considered; the tests are reported in chapter 5.

4.2 National Policy Statement for National Networks

4.2.1 Strategic Policy is contained in the National Networks National Policy Statement (NNNPS) which sets out the policy framework and need case for strategic highway schemes such as the LTC. The following policies are of relevance.

Driving prosperity

4.2.2 Para 2.13 of the NNNPS states "..the Strategic Road Network provides critical links between cities, joins up communities, connects our major ports, airports and rail terminals. It provides a vital role in people's journeys, and drives prosperity by supporting new and existing development, encouraging trade and attracting investment. A well-functioning Strategic Road Network is critical in enabling safe and reliable journeys and the movement of goods in support of the national and regional economies".

Considering beneficial and adverse impacts

- 4.2.3 At para 4.3 the NNNPS states "...in considering any proposed development, and in particular, when weighing its adverse impacts against its benefits, the Examining Authority and the Secretary of State should take into account:
 - its potential benefits, including the facilitation of economic development, including job creation, housing and environmental improvement, and any long-term or wider benefits;
 - its potential adverse impacts, including any longer-term and cumulative adverse impacts, as well as any measures to avoid, reduce or compensate for any adverse impacts".

Options appraisal

4.2.4 At paragraph 4.27 the NNNPS states that "...all projects should be subject to an options appraisal. The appraisal should consider viable modal alternatives and may also consider other options (in light of paragraphs 3.23 to 3.27 of this NPS). Where projects have been subject to full options appraisal in achieving their status within Road or Rail Investment Strategies or other appropriate policies or investment plans, option testing need not be considered by the examining authority or the decision maker. For national road and rail schemes, proportionate option consideration of alternatives will have been undertaken as part of the investment decision making process. It is not necessary for the Examining



Authority and the decision maker to reconsider this process, but they should be satisfied that this assessment has been undertaken".

4.3 HE Strategy Documents

Road Investment Strategy

- 4.3.1 The Road Investment Strategy, March 2015 states that "the Company [HE] will, therefore, engage with other infrastructure providers and private developers to build long-standing relationships that help unlock opportunities for growth, including the construction of new housing, industrial and business sites, while also collaborating with local authorities to identify interventions on and off the network."
- 4.3.2 The strategy states that the "RIS does not seek to predict the future, but takes into account a range of possible outcomes, underpinned by broad evidence, which the Department will continue to build on and review. The Department and the Company [HE] must be an active contributor in efforts to ensure the UK takes advantage of these global technology trends, facilitates investment and boosts overall UK capability."

The Road to Growth: our Strategic Economic Growth Plan

- 4.3.3 The Road to Growth: our strategic economic growth plan, March 2017 sets out "the practical steps which HE is taking to increase its economic contribution in 4 areas:
 - Supporting business productivity and competitiveness, and enabling the performance of SRN-reliant sectors;
 - Providing efficient routes to global markets through international gateways;
 - Stimulating and supporting the sustainable development of homes and employment spaces;
 - Providing employment, skills and business opportunities within our sector".

HE's Strategic Business Plan

- 4.3.4 HE's Strategic Business Plan, October 2017 states that "...we will improve our planning for the next decade and beyond. This will mean:
 - Taking a more responsive and coherent approach to planning one that is better understood by our customers, staff, suppliers and partners;
 - Giving stakeholders more of a say in how we develop the network at a national, route and local level;
 - Exploring new and better ways to stimulate growth;
 - Encouraging innovation especially to exploit the benefits of vehicle and roadside technology;
 - Ensuring our customers have more of a voice in determining investment priorities and how work is delivered;



 Providing for the needs of cyclists, pedestrians and others who walk or ride on, near or across the network".

4.4 LTC scheme objectives

4.4.1 The published scheme objectives are as follows:

Economic	•	To support	sustai	na	able	local	deve	lop	ment	and	regiona	al

- economic growth in the medium to long termTo be affordable to government and users
- To be anordable to government and use
- To achieve value for money

• To relieve the congested Dartford Crossing and approach roads and improve their performance by

providing free flowing north-south capacity

- To improve resilience of the Thames crossings and the major road network
- To improve safety

Community and Environment

To minimise adverse impacts on health and environment

Source: Lower Thames Crossing, Summary Business Case, Route Consultation 2016, Table 2.1

4.5 Testing the Consultation Scheme against strategic policy and scheme objectives

- 4.5.1 The above policy context and the scheme objectives have been distilled into seven core themes which have been used to 'test' the performance of the Consultation Scheme, which is reported in chapter 5. The policy and objectives tests are as follows:
 - 1. Economic growth and driving prosperity
 - 2. Sustainable local development
 - 3. Adequacy of options appraisal
 - 4. Improving accessibility
 - 5. Limiting and reversing environment impacts
 - 6. Innovation and future proofing
 - 7. Robust consultation
- 4.5.2 These are considered in turn below.



Test 1 - Economic growth and driving prosperity

- 4.5.3 National Policy Statement for National Networks (referred to as the NNNPS) para 2.13 "The Strategic Road Network provides critical links between cities, joins up communities, connects our major ports, airports and rail terminals. It provides a vital role in people's journeys, and drives prosperity by supporting new and existing development, encouraging trade and attracting investment."
- 4.5.4 The Road to Growth: Our strategic economic growth plan, March 2017 explains that there are "Three roles that the SRN can play in supporting the economy have been identified:
 - 1. Supporting business productivity and competitiveness, and enabling the performance of SRN-reliant sectors
 - 2. Providing efficient routes to global markets through international gateways
 - 3. Stimulating and supporting the sustainable development of homes and employment spaces."

The Consultation Scheme objectives include "to support sustainable local development and regional economic growth in the medium to long term".

- 4.5.5 Road Investment Strategy, March 2015 sets out "...four strategic goals of the National Network National Policy Statement (NNNPS)". The first explained in more detail as:
 - 1. "Providing capacity and connectivity to support national and local economic activity

The SRN is vital to British businesses and to the successful functioning of our local and national economies. The network not only includes England's main freight and logistics arteries, which connect our international gateways, logistics interchanges and distribution centres, but also inter-urban connections, which help put more people within reach of a wider range of jobs..."

"Ports

With approximately 95% of the UK's goods trade by volume, and 75% of its value, being handled by ports in England and Wales, along with two thirds of all freight being carried on the SRN, the linkages between our ports and strategic roads are vital. Their importance will only grow with the forecast long-term growth in imports and exports by sea. The SRN must enable smooth access to ports, allowing goods and services to be moved into and around the country efficiently and reliably."

"Encouraging economic growth

To ensure the SRN positively impacts growth, we must tackle congestion and delay on the network, particularly on the main freight arteries that connect cities and international gateways. The network must dovetail with other transport developments over the coming decades to improve domestic connectivity, encourage trade and investment, and enable British business to compete in international markets. The Company will, therefore, engage with other



infrastructure providers and private developers to build long-standing relationships that help unlock opportunities for growth, including the construction of new housing, industrial and business sites, while also collaborating with local authorities to identify interventions on and off the network."

4.5.6 Road Investment Strategy post 2020: Planning Ahead, March 2016 sets out under Aim 1: Economy that:

"The road network needs to support key goals of improving productivity and building a stronger economy. We will be particularly alert to opportunities for:

- Helping business to get goods to market: Provide good connections within the UK, as well as to overseas markets via ports and airports...."
- Improving access to jobs: Provide better connections that let people find work in more places, and help wider agglomerations to form".
- 4.5.7 Under Aim 4: Integration:
 - "...We will therefore seek new opportunities for:
 - Linking the strategic road network with ports, airports and rail: Intermodal connections need to be made easy and we will use the opportunity of longterm planning to see where improvements to one mode can support other forms of transport;
 - Integrating the strategic road network with local road networks: Road users want a smooth and reliable journey regardless of which stretch of the network they are driving on. We will continue to work with local highways authorities to ensure that the different parts of the network work as an integrated whole."

Test 2 - Sustainable local growth

- 4.5.8 The NNNPS para 4.3 states "In considering any proposed development, and in particular, when weighing its adverse impacts against its benefits, the Examining Authority and the Secretary of State should take into account:
 - its potential benefits, including the facilitation of economic development, including job creation, housing and environmental improvement, and any long-term or wider benefits."
- 4.5.9 At para 2.13, the NNNPS states "The Strategic Road Network provides critical links between cities, joins up communities, connects our major ports, airports and rail terminals. It provides a vital role in people's journeys, and drives prosperity by supporting new and existing development, encouraging trade and attracting investment."
- 4.5.10 'The Road to Growth: Our strategic economic growth plan', March 2017 gives three roles that the SRN can play in supporting the economy, which include: "...stimulating and supporting the sustainable development of homes and employment spaces."
- 4.5.11 Road Investment Strategy, March 2015 states that "the Company [HE] will, therefore, engage with other infrastructure providers and private developers to



build long-standing relationships that help unlock opportunities for growth, including the construction of new housing, industrial and business sites, while also collaborating with local authorities to identify interventions on and off the network."

4.5.12 'Road Investment Strategy post 2020: Planning Ahead', March 2016 includes under Aim 1: Economy "creating new opportunities for housing and development: Provide the transport capacity to allow towns and cities to grow".

Test 3 - Adequacy of options appraisal

- 4.5.13 At para 4.27, the NNNPS states that "..all projects should be subject to an options appraisal. The appraisal should consider viable modal alternatives and may also consider other options (in light of the paragraphs 3.23 to 3.27 of the NNNPS)".
- 4.5.14 NNNPS para 4.27 states "...where projects have been subject to full options appraisal in achieving their status within Road or Rail Investment Strategies or other appropriate policies or investment plans, option testing need not be considered by the examining authority or the decision maker. For national road and rail schemes, proportionate option consideration of alternatives will have been undertaken as part of the investment decision making process. It is not necessary for the Examining Authority and the decision maker to reconsider this process, but they should be satisfied that this assessment has been undertaken."

Test 4 - Improving accessibility

- 4.5.15 HE's 'Accessibility Strategy Our approach' states that "..we want to address the barriers our roads can sometimes create, help expand people's travel choices, enhance and improve network facilities, and make everyday journeys as easy as possible. This will be achieved by ensuring our network supports and contributes to accessible, inclusive and integrated journeys which are safe, secure, comfortable and attractive."
- 4.5.16 Road Investment Strategy, March 2015 states that "..the government is committed to improving active travel options, such as cycling and walking. Too often the SRN often acts as a barrier to these activities, so we are committed to improving access through building new bridges, crossings and cycle paths...The Company [HE] has also committed to cycle-proofing new schemes as standard, as well as working with Local Authorities to improve end-to-end cycling and walking journeys."

Test 5 - Limiting and reversing environment impacts

4.5.17 The Consultation Scheme objectives include "to minimise adverse impacts on health and environment". In addition, Road Investment Strategy, March 2015 states that "...working closely with local authorities and environmental groups, will allow the Company [HE] to limit, and even reverse, the effects that the network has on its surroundings. It will also move us towards our aspiration of a dramatically lower emission SRN that delivers a net gain in biodiversity and leaves a strong environmental legacy." "A greener network: through its use of environmentally and visually sensitive 'green infrastructure', and management of the verges and open spaces, good design will minimise the air, light, noise, and visual impacts of the SRN. Enhancements to the SRN will meet high standards of design, responding to a local sense of place, and working wherever possible in



harmony with the natural, built and historic environments....A more integrated network: the SRN will be managed as an integrated part of a wider transport network so that users do not encounter friction at the points where it joins other networks when planning or undertaking journeys. Cyclists, pedestrians and equestrians will enjoy safe, extended and integrated network infrastructure that is attractive both for work and leisure travel."

- 4.5.18 'Environment Strategy Our approach', April 2017 states that "This strategy outlines our commitment to improving our environmental outcomes. In doing this, it seeks to help protect, manage and enhance the quality of the surrounding environment, with a focus on people and the built, natural and historic environment. It will be delivered through all aspects of our business and in particular the operation, maintenance and improvement of our network."
- 4.5.19 These policies have been considered in the review of the information contained in the PEIR (Chapter 7 and Appendix A).

Test 6 - Innovation and future-proofing

4.5.20 The Consultation Scheme objectives include "to improve resilience of the Thames crossings and the major road network". In addition, the Road Investment Strategy, March 2015 states that the "RIS does not seek to predict the future, but takes into account a range of possible outcomes, underpinned by broad evidence, which the Department will continue to build on and review. The Department and the Company [HE] must be an active contributor in efforts to ensure the UK takes advantage of these global technology trends, facilitates investment and boosts overall UK capability."

Test 7 - Robust consultation

- 4.5.21 The Strategic Business Plan, October 2017 states that "..we will improve our planning for the next decade and beyond. This will mean:
 - Taking a more responsive and coherent approach to planning one that is better understood by our customers, staff, suppliers and partners;
 - Giving stakeholders more of a say in how we develop the network at a national, route and local level;
 - Exploring new and better ways to stimulate growth;
 - Encouraging innovation, especially to exploit the benefits of vehicle and roadside technology;
 - Ensuring our customers have more of a voice in determining investment priorities and how work is delivered;
 - Providing for the needs of cyclists, pedestrians and others who walk or ride on, near or across the network".
- 4.5.22 This test is considered under the adequacy of consultation in chapter 8.



5 Reviewing and Testing the Consultation Scheme - Design Elements

5.1 Introduction

- 5.1.1 This section covers the following design elements of the scheme:
 - Adequacy of options appraisal;
 - The Port of Tilbury and Tilbury Link Road;
 - Rest and Services Area (RaSA) in East Tilbury;
 - A13 connections: Orsett Cock and Manorway junction;
 - Proposed road structures, road realignments and control buildings;
 - Resilience;
 - Public Rights of Way (PRoW) and Green Bridges;
 - Effects on the Green Belt;
 - Travellers' Site;
 - Effects on Special Category Land;
 - Mitigation for the Operational Scheme; and
 - Design Features landscape, flooding and ecology.

5.2 Adequacy of options appraisal

- 5.2.1 Although an options appraisal has been undertaken to select the preferred route for the LTC, there is no available evidence that an options appraisal has been carried out to inform the configuration of the Consultation Scheme (junction locations, junction types, restricted movements, Public Rights of Way crossing locations, scheme height, alternative modes, etc).
- 5.2.2 Whilst the LTC is not part of the Road Investment Strategy it is identified as a scheme to be developed for the next 'Road Period'. It is included in the draft Road Investment Strategy 2. The consultations undertaken in 2013 and 2016 consider the location options and route options respectively but it is considered that the appraisal which is available and the consultations to date have not satisfactorily considered options on the configuration of the Consultation Scheme.
- 5.2.3 The traffic modelling output available with the consultation documentation does not include results of any option testing and is not detailed enough to understand the scheme impacts on the local networks and residents, businesses, open countryside and designated environmental areas.



- 5.2.4 Local junction improvements and other mitigation may be necessary and should be funded and delivered with the scheme.
- 5.2.5 The Council is actively engaging with Highways England however based upon the consultation material available the Consultation Scheme proposals appear contrary to Test 3 (Options Appraisal) and Test 7 (Robust Consultation).
- 5.2.6 Due to deficiencies in the available information on the option appraisal and impacts, it is recommended that the Council should reserve an entitlement to supplement or modify its consultation response in light of additional information which is likely to be forthcoming.

5.3 The Port of Tilbury and Tilbury Link Road

Context

- 5.3.1 The Tilbury Link Road was included in the non-statutory consultation, which closed in March 2016, but has not been included in the Consultation Scheme and the rationale for this is not clearly stated in the consultation materials, particularly as the Department of Transport England's 'Port Connectivity: the current picture' confirms that the Lower Thames Crossing is expected to offer new connections, as well as improved journey times and network reliability.
- 5.3.2 The Port of Tilbury is of National and Regional importance bringing £388m Gross Value added to UK, handling some:
 - 16m tonnes of cargo processed each year;
 - 3.5m tonnes paper and forest products paper year: Largest paper handling port in UK;
 - 2m tonnes recycled products p.a: largest waste/recycling export port in UK;
 - 1.4m tonnes of imported/exported Grain p.a: largest import and export terminal for grain in UK. Handling about 17% of the country's total import wheat requirements.
- 5.3.3 Other statistics relating to the Port include:
 - The port is home to the London Container Terminal (LCT) and the largest reefer facility in the UK;
 - 1,400 reefer plugs: Europe's largest terminal for refrigerated containers;
 - 25,000 NFT Chilled Distribution pallets are stored;
 - 100,000 cars per year imported/exported;
 - 100,000 cruise passengers p.a;
 - 500,000 containers p.a.
- 5.3.4 The Port of Tilbury is one of the largest employers in Thurrock with:



- 3,500 employees at the Port;
- 50 apprentices;
- 8,300 local jobs supported by the Port;
- 5,500+ new jobs due to be generated at the London Distribution Park and Tilbury 2 sites.
- 5.3.5 Port-related employment accounts for some 1 in 5 of the employed population of the Borough (estimated 12,443) and 20,000 jobs (25%) of the total employed in the ports sector in England (2015) are employed at London and Medway ports, which includes the Port of Tilbury. Some £2,100m Gross Value Added (34%) of the total contribution made by all ports in England (2015) is made by the London and Medway ports.
- 5.3.6 The largest Amazon fulfilment centre in Britain is already being built on site and "...will help triple employee numbers at Tilbury from 4,000 to 12,000 in the next decade" (Financial Times 5 Feb 2017).
- 5.3.7 The Tilbury 2 investment will see the amount of trade passing through the port reach 32 million tonnes each year, equivalent to more than 1 tonne every second. Ports directly generate £1.7 billion of trade every year, however their true value to the UK economy is worth more than three times that figure (£5.4 billion) when indirect impacts such as the port industry's spending on vehicles, construction and business services are considered.
- 5.3.8 The Port of Tilbury and the people that work there will play a major role in helping the UK to increase international trade after the UK leaves the European Union. (see https://www.gov.uk/government/news/tilbury-port-to-capitalise-on-opportunities-to-boost-trade Government press release, 18 Oct 2018).
- 5.3.9 Whilst traffic leaving the port will be able to access the Consultation Scheme to travel north-bound and south-bound, traffic access to the port is not straight forward, as would be expected for a major port facility, and will still need arrive via the A13 (see para 5.3.12 below). The journey time from the M2 to the Port of Tilbury would be expected to be significantly shorter with direct access from the LTC.

Review findings

- 5.3.10 It is not clear from the evidence presented within consultation materials why the proposed connection to the Port of Tilbury has been removed and option testing is not provided. Without the Tilbury Link Road, traffic 'to' the port will not able to use the Consultation Scheme. From the south east, traffic will need to continue to use the A2, Dartford Crossing, A13 and A1089 route. From the north, traffic will continue to use the M25, A13, and A1089.
- 5.3.11 It is understood that the A1089 (Asda) roundabout has been tested and options considered to provide direct access from the Consultation Scheme 'to' A1089/Port of Tilbury, although this testing is not available in the consultation documentation. It is also understood that due to land constraints, a solution for direct access was not identified. It is not clear in the consultation documents why the Tilbury Link



Road has not been considered as an alternative solution to achieve direct access to the Port of Tilbury.

It is considered that the re-instatement of the Tilbury Link Road in the LTC scheme, with appropriate traffic management to prevent rat-running in the event of congestion on the LTC, would offer new connections, improved journey times and network reliability to a port facility of strategic importance. Its exclusion from the Consultation Scheme is considered to be contrary to Test 1 (Driving prosperity), Test 3 (Options Appraisal) and Test 4 (Improving Accessibility). There is no evidence that the configuration selected for the Consultation Scheme optimises journey times, reliability and accessibility to the Port of Tilbury to support its planned and aspirational growth, associated with opening new markets and attracting new businesses.

5.4 Rest and Services Area (RaSA) in East Tilbury

- 5.4.1 Section 12.4 of the LTC 'Approach to Design, Construction and Operation' document sets out information relating to the Rest and Services Area (RaSA) proposed in East Tilbury however it is not evident that the full range of potential options and locations has been considered, contrary to Test 3 (Options Appraisal). An option further north should be considered, either inside or outside of the Borough, which could provide a new junction to enable a potential future growth area around South Ockendon to meet Test 2 (Sustainable local growth).
- The RaSA is located on land that has been put forward through the Borough's 'Call for Sites' for housing at East Tilbury. This potentially affects the Borough's ability to deliver its development needs (see para 3.3.6 et seq.) and is therefore contrary to Test 2 (Sustainable local development).
- The RaSA is expected to operate 24 hours every day. The RaSA is likely to give rise to noise, air quality, visual and lighting impacts on local residents and other sensitive receptors arising from the scale and nature of the development and related activities, there are also concerns about the land quality in this area and the ability of any mitigation planting to establish. Overall it is considered that this is therefore contrary to Test 5 (Limiting and reversing environment impacts).
- As the RaSA is expected to be privately delivered, which would introduce another level of uncertainty; it is important that the any detailed designs and environmental controls are agreed by the Council, as planning and highway authority, including any approvals relating to the discharge of related DCO Requirements.

5.5 A13 connections: Orsett Cock and Manorway junction

- 5.5.1 There are a number of significantly restricted movements at the proposed junction with the Consultation Scheme and the A13, due to its proposed configuration. These are:
 - From the Consultation Scheme south, travelling north-bound:
 - to the A13 (west) the A13 towards Thurrock urban area cannot be reached directly - this requires traffic to



undertake a detour along the A13 to u-turn at the Orsett Cock junction.

- to the A1089/Tibury Port the A1089 to Tilbury Port cannot be reached directly - this requires traffic to undertake a significant detour along the A13 to u-turn at the Manorway junction.
- To the Consultation Scheme south, travelling south-bound:
 - from the A13 (west) traffic cannot arrive from the A13 (west) from Thurrock urban area - this requires traffic to undertake a significant detour along the A13 to u-turn at the Manorway junction.
 - from A128 traffic cannot arrive from the A128 traffic would need a major detour down the A13 to u-turn at the Stifford interchange (with the A1019), then back along the A13 eastwards to u-turn at Manorway junction.
- From the Consultation Scheme north, travelling south-bound:
 - to the A13 (west) the A13 towards Thurrock urban area cannot be reached directly - this requires traffic to undertake a detour along the A13 to u-turn at the Orsett Cock junction. It is acknowledged that the existing M25 will continue to provide an attractive route.
 - to the A1089/Tilbury Port the A1089 to Tilbury Port cannot be reached directly - this requires traffic to undertake a significant detour along the A13 to u-turn at the Manorway junction.
- To the Consultation Scheme north, travelling north-bound:
 - from the A13 (west) traffic cannot arrive from the A13 (west) from Thurrock urban area - this requires traffic to undertake a significant detour along the A13 to u-turn at the Manorway junction. It is acknowledged that the existing M25 will continue to provide an attractive route.
 - from A128 traffic cannot arrive from the A128 traffic would need a major detour down the A13 to u-turn at the Stifford interchange (with the A1019), then back along the A13 eastwards to u-turn at Manorway junction.

Note: direct access to/from the A1013 Stanford Road and/or B188 Baker Street is also not possible on to the Consultation Scheme, as an alternative.

5.5.2 There is no evidence within the consultation documentation to explain the selected junction configuration or the options tested. This is therefore contrary to Test 3 (Options Appraisal).



- 5.5.3 There are therefore no direct connections between Thurrock urban area and the Consultation Scheme, except 'from' the A1089. These restricted movements (alongside the removal of the Tilbury Link Road from the Consultation Scheme) constrain the potential for the scheme to improve accessibility to/from the Borough, and therefore economic growth and local development.
- 5.5.4 The inclusion of the Tilbury Link Road, as discussed above, would provide the opportunity to relieve the currently proposed u-turning operations at Orsett Cock and Manorway junctions.
- 5.5.5 The junction at A13 to/from Lakeside Shopping Centre has suffered with significant congestion problems for many years due to the lack of east-facing slip roads. After 20 years and much lobbying, east facing slip roads are now planned. There is no evidence to demonstrate that similar issues will not arise due to the restricted movements planned at the A13 junctions. It is understood that the Council is concerned that history will be repeated without west-facing slips on the LTC to/from the A13.
- 5.5.6 Overall, the Consultation Scheme would appear contrary to Test 1 (Economic growth and driving prosperity), Test 2 (Sustainable local development), Test 4 (Improving Accessibility) and Test 6 (Innovation and future proofing).

5.6 Proposed road structures, road realignments and control buildings

Road structures - Mardyke and E Tilbury

- 5.6.1 The evidence is not available to demonstrate what opportunities have been explored to lower the vertical alignment of the Consultation Scheme, particularly through the Mardyke Valley and at Tilbury over the railway loop line. This is contrary to Test 3 (Options Appraisal).
- 5.6.2 At Mardyke, it is understood that there are various design restrictions relating to, for example, clearance height required for dredging, however, the potential visual impact is high. In order to ensure that potential environmental impacts are limited (Test 5), it is recommended that the design parameters and potential restrictions are thoroughly examined.
- 5.6.3 At East Tilbury, consideration in the design needs to be given to provision for rapid access for emergency vehicles. It is understood that a problem currently exists (see para 3.3.7 above) and it is considered that this will be exacerbated by the Consultation Scheme proposals, contrary to Test 4 (Improving accessibility).

False cuttings and other design mitigation

- 5.6.4 The assessment of the adequacy of the proposed false cutting to mitigate noise, visual and health impact is not available, contrary to Test 3 (Options Appraisal) and potentially Test 5 (Limiting and reversing environment impacts).
- 5.6.5 It is recommended HE engages with the Council in the suitability, design and effectiveness of this and other proposed physical design mitigation to address potential adverse effects on the Borough's residents eg bunds, cut and cover tunnels or lowering vertical alignment particularly where it is close to residential areas.



Passive provision for future development

5.6.6 As part of the on-going consultation, it is recommended that HE works with the Council to seek to ensure that appropriate passive provision is made in the Consultation Scheme to deliver future development planned in the Borough, in order to fulfil policy Test 6 (innovation and future-proofing).

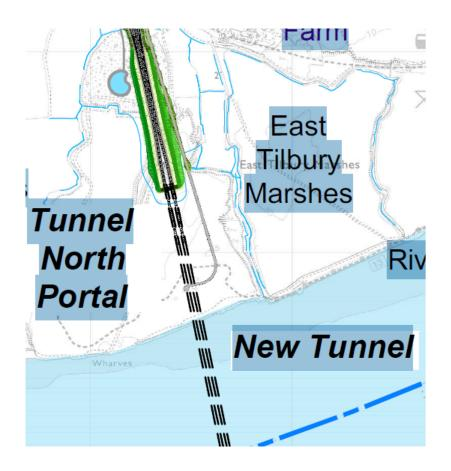
Realignment of Rectory Road

5.6.7 As part of the proposed reconfiguration of the A13 Junction the Consultation Scheme makes provision for the realignment of Rectory Road. This would effectively sever the Orsett Showgrounds and be contrary to Test 5 (Limiting and reversing environment impacts).

Tunnel control buildings

5.6.8 The location and configuration of the proposed tunnel control buildings and access road at the North Portal approach are shown in the followings extracts from the consultation materials in Plates 5.1 and 5.2 below.

Plate 5.1: extract from consultation materials showing indicative location and alignment of LTC control buildings and access road









- 5.6.9 The evidence is not available to demonstrate what options have been explored in relation to the location and design for control buildings and access road, as shown in the above plates. This is contrary to Test 3 (Options Appraisal).
- 5.6.10 In order to ensure that potential environmental impacts are limited (Test 5), it is recommended that the design and locational parameters can be presented by HE.

5.7 Resilience

- 5.7.1 The LTC has been designed for a life span of some 100 years, yet there is no evidence within the consultation material which presents where the design has considered or safeguarded for resilience to future change, such as travel trends, mode shift and emerging technologies. Such work would provide flexibility, for example:
 - to accommodate high occupancy/public transport prioritised lanes in the future to facilitate technologies such as autonomous shuttle buses;
 - to safeguard/ deliver bus priority advance lanes to and from the tunnel enabling dedicated public transport links across the river between Thurrock and Kent, particularly to the railway (offering more direct regular services into London) and/or Kent Thameside Fastrack services at Gravesend;
 - to accommodate rail across the river.
- 5.7.2 By way of example, the west facing only slip roads were delivered in the 1980s at the A13/A126 junction to provide access to Lakeside shopping centre. A recent



government announcement has allocated £50m to deliver new A13 slip roads, after decades of congestion caused by the restricted access. There is concern that the restrictions into and out of the Borough which are part of the Consultation Scheme will cause similar delays and constraint on connectivity and economic growth. This is contrary to Test 6 (Innovation and future-proofing).

5.8 Public Rights of Way (PRoW) and Green Bridges

Policy context

- 5.8.1 HE's Road Investment Strategy, March 2015 states that "working closely with local authorities and environmental groups, will allow the Company to limit, and even reverse, the effects that the network has on its surroundings. It will also move us towards our aspiration of a dramatically lower emission SRN that delivers a net gain in biodiversity and leaves a strong environmental legacy.".... "A greener network: through its use of environmentally and visually sensitive 'green infrastructure', and management of the verges and open spaces, good design will minimise the air, light, noise, and visual impacts of the SRN. Enhancements to the SRN will meet high standards of design, responding to a local sense of place, and working wherever possible in harmony with the natural, built and historic environments....A more integrated network: the SRN will be managed as an integrated part of a wider transport network so that users do not encounter friction at the points where it joins other networks when planning or undertaking journeys. Cyclists, pedestrians and equestrians will enjoy safe, extended and integrated network infrastructure that is attractive both for work and leisure travel."
- 5.8.2 HE's Environment Strategy Our approach, April 2017 states that "This strategy outlines our commitment to improving our environmental outcomes. In doing this, it seeks to help protect, manage and enhance the quality of the surrounding environment, with a focus on people and the built, natural and historic environment. It will be delivered through all aspects of our business and in particular the operation, maintenance and improvement of our network."
- 5.8.3 These policies should be considered in the light of the following discussion relating to PRoW and Green Bridges.

PRoW

The Consultation Scheme makes provision for the replacement/re-provision of PRoW which are affected by the proposals however further details are sought in relation to the temporary provision during the construction phase. In addition, as encouraged by policy outlined above, it is recommended that opportunities are explored as to the creation of new or re-provision of existing PRoW as Green Bridges, where this is appropriate.

Green infrastructure – Green Bridges

5.8.5 Green infrastructure is referred to in the PEIR in a number of sections as a potential form of mitigation for loss of habitats and other environmental impacts. Proposals for green infrastructure are to be developed in association with Green Infrastructure Report to be provided at an unspecified date.



- 5.8.6 The only forms of green infrastructure specified in the consultation documents are 'green bridges', and 'green structures on the A2 corridor'. It is unclear what other forms of green infrastructure, if any, may be utilised in the Consultation Scheme as mitigation.
- 5.8.7 Green bridges, among other forms of green infrastructure are recommended in the NNNPS as potential forms of environmental mitigation in support of new and existing habitats (section 5.36). The location of the potential green bridge is presented in Map Book 1: General Arrangements. The purpose of green structures is to mitigate any fragmentation effects and improve mobility of species through the provision of green corridors between existing habitats. In addition, such bridges provide the potential to reduce the visual impact of standard bridge crossings.
- 5.8.8 The example below (Plate 5.3) is from Sheet 14 of Map Book 1: General Arrangements Map, showing the proposed Green Lane Green Bridge.

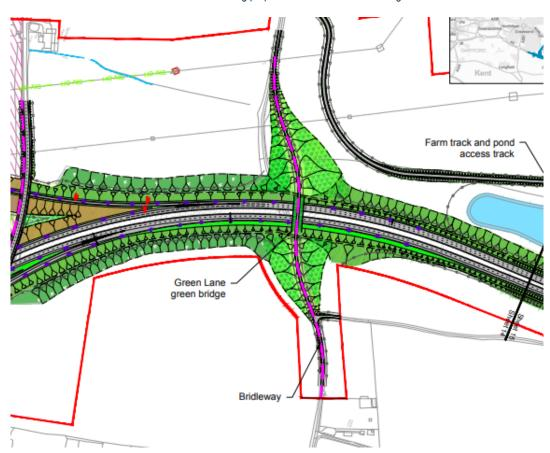


Plate 5.3: extract from consultation materials showing proposed Green Land Green Bridge

5.8.9 The design and specifications of a green bridge, and its effectiveness as a form of mitigation, is not discussed in the PEIR or Approach to Design Construction and Operation document. It is therefore considered that the proposals are contrary to Test 3 (Options Appraisal) and there is no evidence to demonstrate the Consultation Scheme meets Test 5 (Limiting and reversing environment impacts).



5.9 Effects on the Green Belt

5.9.1 The Consultation Scheme is located, in part, in designed Green Belt within the Borough. Whilst it is acknowledged that the Council is itself under pressure to release Green Belt land (for example, see para 3.3.14 above) this release will be in areas that are most sustainable. In relation to the Consultation Scheme, it is noted that the 'very special circumstances' test will apply for inappropriate development in the Green Belt.

5.10 Travellers' site

- 5.10.1 The Consultation Scheme proposes to remove a Travellers' site located at Gammon Field, in the vicinity of the proposed A13 junction. No information is provided on impacts on this community or their future accommodation. A potential area is proposed (in red), as shown on General Arrangement Plan Sheet 12, reproduced below. The site is displayed however no proper or effective assessment of the site is provided in the PEIR or other consultation material relating to the site characteristics (above face value characteristics shown on the plan), why this site was selected against other options, or any specific consultation held with the Traveller community. For these reasons, this provision fails Test 3 (Options Appraisal).
- 5.10.2 In consideration of the site at face value, location-wise, it is the type of site that has the potential to be suitable for a Travellers' site. However, any site selection should be subject to a variety of assessments to ensure suitability, on:
 - the impacts of noise and similar effects of the Consultation Scheme on future residents;
 - the ability of the site to serve the community in terms of size, and site arrangements including after the removal of undevelopable land through, for example, any potential buffer for pylons, Flood Zones 2 or 3, or land with unsuitable contours:
 - landscape and visual impact; and
 - impact on the Green Belt.
- 5.10.3 For this reason, it cannot be assured that this site selection meets the requirements of Test 5 (Limiting and reversing environment impacts).



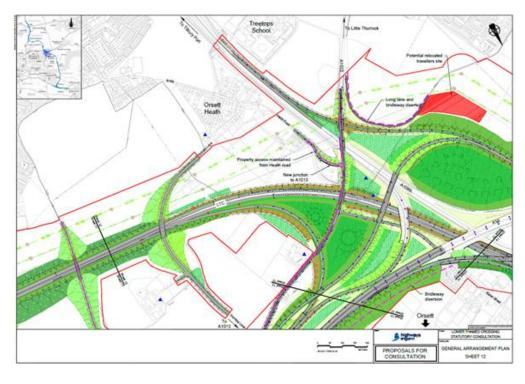


Plate 5.4: extract from consultation materials showing indicative location for replacement Travellers' site

5.11 Effects on Special Category Land

5.11.1 It is unclear the extent to which Special Category Land is affected by the Consultation Scheme, if any. It is recommended that the Council seek an early opportunity to discuss this with HE.

5.12 Mitigation for the Operational Scheme

- 5.12.1 There are a range of elements relating to mitigation for the operational scheme which are likely to require further engagement between the Council, other stakeholders such as the police and emergency services and HE, those elements highlighted at this stage are:
 - Tunnel operations procedures for dealing with accidents and emergencies in the tunnel;
 - Tunnel operation measures put in place to avoid rat-running during routine closure of the Dartford Crossing;
 - Operation of the RaSA treatment of illegal HGV parking and maintaining cleanliness of laybys;
 - Effects on wider network trunking the A13 from the A1089 to Manorway;
 - Effects on wider network traffic safety and treatment of existing accident hotspots;
 - Mitigation planting possible use of willow planting as a sustainable crop.



5.13 Design Features - landscape, flooding and ecology

Introduction

5.13.1 This section deals with the 'environmental' design features relating to the Consultation Scheme.

Mardyke crossing

- 5.13.2 There are extensive areas of Flood Zone 3 across the area associated with the Mardyke floodplain. North of the A13 junction the route is proposed to be at about ground level for about 1km before climbing to cross the flood plain of the Mardyke. The route crosses the Mardyke flood plain for 2km with about 1.5km of embankment up to 7.5m high and a 450m long viaduct across the Mardyke river and nearby Golden Bridge Sewer.
- 5.13.3 Initially the route between the A13 and M25 crossed the Mardyke Valley on a low embankment about 4m high. It also crossed the Mardyke river and the nearby main rivers (Orsett Fen Sewer and Golden Bridge Sewer) on short individual single span structures which were slightly wider than the rivers. Subsequently a hybrid option was chosen with a shorter viaduct (about 450m) over the Mardyke river and Golden Bridge Sewer and embankment (about 980m total length) across the rest of the area with a single span (about 50m) over Orsett Fen Sewer.
- 5.13.4 The main reasons for selecting this option are cited as: "Including a viaduct gives a more open aspect reducing the visual impact in this open area; A combination of viaduct and embankment is a more cost-effective solution than a viaduct over the whole of the valley; A shorter viaduct will be less of a long-term maintenance issue than the longer viaduct while it will still present an opportunity for architectural treatment that minimises visual impact; Reducing the length of embankment reduces the volume of flood compensation and consequently the amount of land compared to the preferred route and option 1 making it easier to find suitable land."
- 5.13.5 While the consultation material suggests that a balance has been struck between the solutions of a viaduct or embankment, both still offer significant adverse impacts on the landscape in terms of visual amenity and substantial land modification, with all of its associated risks. It is not apparent that options to form a tunnel for all or part of the route have been considered in order to eliminate these environmental impacts. For these reasons this element of the Consultation Scheme is considered to fail Test 3 and Test 5.

Flood Risk Assessment – compensation and mitigation

- 5.13.6 A great deal of integral environmental information is withheld from the consultation material pending the publication of a Flood Risk Assessment (FRA).
- 5.13.7 Areas for flood plain compensation are selected in consultation with the Environment Agency in the process of preparing an FRA. Flood compensation areas are created by earthworks which increase the capacity of a flood plain in response to the impacts the project will have on drainage capacity in an area, and to mitigate for increased risk of flooding caused during construction and operation of the Consultation Scheme.



- 5.13.8 HE proposes a staged approach to flood compensation, with areas progressively growing as the need for flood compensation capacity develops. Flood compensation will be needed for the temporary works as well as permanent works. The implementation of these areas will form part of the early construction programme (enabling works).
- 5.13.9 In addition to provision for flood area compensation, the scheme must also consider mitigation measures for flooding and impacts on water quality as a result of the scheme. These include the uptake, location and detailed design of the following measures:
 - flood defences of the north tunnel portal;
 - bridge deck levels and spans:
 - road levels:
 - a main drainage strategy including dealing with exceedance flows;
 - pollution control and water quality;
 - runoff assessment;
 - location of surface water balancing facilities; and
 - specific techniques that may be used to mitigate pollutant runoff include attenuation ponds and swales.
- 5.13.10 Prior to the FRA being completed, it is not possible to meaningfully comprehend the significance of flood risk impacts or respond to options for compensation and mitigation approaches yet to be included in the Consultation Scheme. For this reason it is considered that the Consultation Scheme fails Test 3 and Test 7.

Approach to ecological and habitat replacement areas

- 5.13.11 The PEIR states that the process of determining areas for habitat creation is ongoing in preparation of the ES. The purpose this ongoing process is to identify the most suitable areas for potential habitat creation where significant effects on designated areas and protected species have been identified. These areas fall under the following categories (contained in Map Book 1): Ancient Woodland, Replacement Open access Land, Environmental Improvement Works, Proposed Woodland Planting, Proposed Grassland planting, and Areas Returned to Agriculture.
- 5.13.12 The process for selecting and assessing the effectiveness of these areas as forms of mitigation is not made clear in the PEIR. It is not detailed if new areas of compensation are commensurate with the loss caused by the project. It is also not identified if further work to identify such areas will be the subject of engagement with stakeholders such as the Council. It is recommended that this is clarified by HE.



Potential receptor sites for translocation of protected species

- 5.13.13 HE has identified potential habitat replacement areas where protected species can be translocated. To avoid undue stress to species HE proposes to prepare multiple replacement habitat areas, including an area for translocation of species affected by early construction activity. This approach removes the need for multiple translocations of individuals. It also has the added benefit that significant areas of replacement habitat will have more time to develop.
- 5.13.14 Potential receptor sites are identified in Map Book 1: General Arrangements. Two significant potential sites are located just to the east of the route near the Thames on the northern side. It is recommended that the Council and HE maintain dialogue to seek agreement about the suitability of the proposed sites and their long-term use and maintenance.

Potential receptor site for excavated material/landscape enhancement

5.13.15 A large potential receptor site for excavated tunnel material is identified in Map Book 1 around the land at Goshems Farm, on the Thames side of the northern tunnel portal. This land also comprises a designated LWS (Local Wildlife Site), however it is anticipated a large proportion of this (70ha) will have been destroyed during 2018 due to the importing of spoil from Thames Tideway and spreading it to raise the height of the land at Goshems Farm. Accordingly, it is likely to be deselected as a LWS and therefore its value reduced however the effect of the LTC mitigation works here on the mitigation associated with the Tideway project need to be considered. It is recommended that the Council and HE maintain dialogue to seek agreement about the suitability of the proposals and long-term use and maintenance of the site.



6 Reviewing and Testing the Consultation Scheme - Construction, Logistics & Utilities

6.1 Introduction

6.1.1 This chapter considers those aspects which relate to the construction of the Consultation Scheme together with the proposed utilities diversion works which are required to enable the develop of the scheme. It is acknowledged that the information relating to these aspects, presented in the consultation materials, is still at an early stage in design development, however the intention of this chapter is to provide observations and highlight those areas of potential concern which will need to be addressed by the HE design team as the scheme design and assessment work progresses.

6.2 Construction arrangements and methods

- 6.2.1 Overall there is little detail at this stage on the actual methods of construction to be employed, and, importantly, the interaction that these methods might have with design. Methods of construction can have significant impacts on the design of such projects and their potential environmental impacts. For example, if site-won sand and gravels are used, supplemented by marine imported aggregates, there would be a considerable reduction on the impact of vehicle movement on the local roads.
- 6.2.2 There is no evidence of the consideration given to the interaction of method, design and the potential reduction of impacts. Due to this, it is not known where potential adverse effects could in fact be designed out of the project and hence avoided, as opposed to fully or partially mitigated at potentially great effort and cost.
- 6.2.3 Little indication is made of the construction techniques to be employed. The mitigations imply, though, that these will be conventional.

CEMP and CoCP

6.2.4 Section 2.18 of the PEIR indicates that activities during the construction phase will be subject to measures defined within a Construction Environmental Management Plan (CEMP) and that a Code of Construction Practice (CoCP) will be prepared "..which will outline the measures to be implemented through the CEMP to minimise adverse effects during the construction phase, including measures for control of pollution". The Council would welcome an early understanding of the content of these documents and how they will be applied during the construction phase.

6.3 Construction compounds

6.3.1 The main tunnelling compound is large and appears to contain the main site offices. The main compounds at the A13 and M25 are mentioned but no location indicated and no land take specifically indicated.



6.3.2 Access to compounds with the use of local roads is possible although the creation of temporary haul roads from more major roads will be considered. Temporary haul routes for the tunnel are being considered from the A1089 or Fort Rd via RWE. It is noted that the former is likely to be a considerable road in its own right.

6.4 Land take

- 6.4.1 New motorway schemes are generally constructed within the site boundaries with additional land potentially required for related necessary activities. Some activities are noted below:
 - Site compounds currently identified for the tunnel activity;
 - Borrow pits and surplus/unacceptable spoil deposition –surplus deposition is identified. No borrow pits for earthworks are identified;
 - Materials abstraction (e.g. granular materials) the use of a potential borrow pit for sand and gravel within the development area is mentioned. It is not clear if this is taken from within the development boundary or additional land will be taken:
 - Temporary works (e.g. road diversions) none identified;
 - Utility diversions relocation of overhead lines identified only;
 - Special requirements potential jetty shown, including access from site.

6.5 Construction logistics

- 6.5.1 Table 12.9 in the PEIR (Potential effects and mitigation measures during construction PEIR, Ch 12) states "..the Project is expected to require a significant quantity of materials during construction". This is a certainty, yet there is little evidence that the requirements for materials has been researched and that a robust supply, use and disposal strategy established.
- 6.5.2 A segment factory located in the Borough at the North tunnel portal is considered, which produces tunnel segments onsite to enable easy access to the tunnel. The supply or materials for this plant is not specifically discussed but the mode used for transporting these materials may have significant effects, particularly on the road network.
- 6.5.3 There is insufficient detail on the likely haul routes and the impacts on local roads. The proposed Construction Travel Management Plan (CTMP) would need to be extremely robust to support the management of the haul roads and marine movements and would need to include, amongst other things, a Navigational Risk Assessment on marine movements.
- Marine transport is considered in outline for the delivery of the Tunnel Boring Machine (TBM) and materials delivery and removal although it is not clear what these are and the benefits. It is unclear is the current jetty arrangement indicated is sufficiently sized for these tasks. It extends the existing East Tilbury jetty used for land raising.



- 6.5.5 If materials are to be transported by road, it would be positive to see consideration of the option to deliver the majority of materials to the LTC A13 main compound, which can then be distributed along the line of the works. This would reduce the potential impact upon the local road network.
- 6.5.6 The PEIR makes general statements about the aspiration to source materials locally but no reference is made to the criterion on which these decisions will be made, for example e.g. price, availability, or other.
- 6.5.7 Spoil disposal and reuse for the tunnelling materials is not clear. It is noted that the slurry can be a difficult material to handle in the short and long term.

6.6 Construction phase: materials sourcing, employment and accommodation

- 6.6.1 The Council has no surety that local sourcing would be given proper consideration. This should be extended not only to materials but to workers, plant and equipment, thereby helping to support local workers and businesses and to minimise the environmental effects of these resource streams.
- 6.6.2 Section 2.18 of the PEIR indicates that one of the 'key components of the construction compounds' is the provision of 'welfare and staff accommodation facilities'. Details of the strategy for worker accommodation and related mitigation should be provided by HE which should include:
 - a. Review of the strategy objectives;
 - b. Accommodation options being considered (eg. floating accommodation, new build (temporary), new build (permanent), other off-site;
 - c. Volume, location and phasing of housing/landtake needed (both peak/average, in or outside red line boundary);
 - d. Consideration of potential social/community effects, associated mitigation, and other ancillary social provision, both temporary and permanent;
 - e. Post construction uses: options considered and phasing i.e when does this become available for non-LTC uses?
 - f. Identification of benchmarks and exemplar projects.

6.7 Utilities

- 6.7.1 Given the strategic location of the Borough and south Essex, there is an extensive range of utilities running through the area, a significant number of which are proposed to be diverted or altered as part of the enabling works for the Consultation Scheme. The extent of these is described in section 2.17 of the PEIR and an indicative plan of utility diversions is provided in PEIR Figure 2.
- 6.7.2 Para 2.17.1 of the PEIR states that "...the route will require the diversion or alteration of overhead high voltage electricity transmission and distribution lines. In addition, there are large high pressure gas feeder mains that will need diversion".



Para 2.17.2 continues "..at the three main junctions, the A2, A13 and the M25, the route will require complex diversions including: high, medium and low-pressure gas distribution mains, high pressure water mains and sewers, underground electricity distribution cables and a range of telecommunications cables including fibre optic cables. In addition, there could be low voltage electricity cables, small water mains and other utilities that may need diversion or protection works".

- 6.7.3 The PEIR goes on to state that disruption of existing services "will be minimised through careful planning and liaison with the utility providers and construction works programme" and that it is assumed that some of the major diversions will be done as part of early enabling works.
- 6.7.4 The full extent of proposed diversions, the phasing of the works, identification of any development land that may be sterilised, and any mitigation measures is required to fully understand the extent of the disruption to the Borough and the likely significant environmental effects. This would include any temporary or permanent utility works required to service the tunnelling and construction activities.
- 6.7.5 In order to fully understand the potential effects, it is recommended that all utility works required for the scheme, including those which may be undertaken under Permitted Development rights or for which consent would be sought via another (non-DCO) consent process, are fully assessed by HE and reported in the Environmental Statement.

6.8 Treatment of northern tunnel portal

- 6.8.1 It is understood that one option being considered for the beneficial re-use of tunnel spoil material is to deposit it close to source at the northern portal. This is considered a sustainable option, minimising the distance the waste is transported and providing the opportunity for the improvement of brownfield land in this location.
- 6.8.2 It is acknowledged that consideration of this option is at an early stage and therefore the Council would wish to be involved in the design process to ensure that the outcomes align with its aspirations for future development is this area, should the LTC scheme proceed. The specific areas of interest to the Council are likely to be:
 - a. Land improvement and waste treatment strategy for the northern portal construction area;
 - b. Realising benefits of land improvement at the northern tunnel portal and how these can this align with long term plans for area;
 - c. Identifying the location of new development platforms and the nature of suitable end uses and any constraints on future development;
 - d. Identifying the location of landscaped areas;
 - e. Understanding of spoil treatment methods, including:
 - Potential effects (construction) and mitigation for sensitive receptors;



- ii. Potential effects (permanent), particularly any landscape/visual/heritage assets;
- f. Phasing when will sites are available and the potential for temporary (meanwhile) and permanent uses;
- g. Availability of sites LTC only (during construction) or TC uses?
- h. Long term ownership/maintenance requirements of the improved land.

6.9 Recommendations

- 6.9.1 It is acknowledged that the information relating to the construction phase and the proposed enabling works are still at an early stage in design development however it is recommended that the Council actively engages with the HE design team to ensure that the areas of potential concern, highlighted above, can be appropriately addressed by the team as the scheme design and assessment work progresses. Areas for further engagement include:
 - a. further information should be supplied by HE as to proposed construction arrangements, methods and logistics. This would be to ensure that potential adverse effects are avoided or minimised and that appropriate mitigation can be considered for likely significant residual effects. Information sought should include, but not be limited to, details relating to:
 - Construction compounds outline layout and principal construction activities;
 - Construction logistics and off-site facilities eg segment factory;
 - Materials abstraction and waste management strategy;
 - Borrow pits and haul road strategy;
 - Temporary works (e.g. road diversions);
 - On- and off-site enabling works;
 - Special requirements, including use of jetty and import of abnormal loads.
 - b. Utilities: information should be supplied by HE as to the full extent of proposed utility diversions, the phasing of the works and any mitigation measures. This would include any temporary or permanent utility works required to service the tunnelling and construction activities;
 - c. Construction Environmental Management Plan (CEMP), Code of Construction Practice (CoCP) and the Construction Travel Management Plan (CTMP): draft documents should be supplied by HE for early consideration by the Council;
 - d. Construction phase: materials sourcing, employment and accommodation. HE to supply details of consideration being given to local sourcing of



- materials and workers together with the draft strategy for worker accommodation;
- e. Northern portal: the Council would wish to be involved in the design process to ensure that the outcomes proposed for any land improvement at the Northern Tunnel Portal align with its long-term development aspirations.



7 Health and Environmental Impacts – Review of the PEIR

7.1 Introduction

- 7.1.1 This chapter summarises the findings of the review of the PEIR, seeking to identify any significant omissions and/or limitations in the assessment currently being undertaken by HE.
- 7.1.2 The policy test which has been considered in this aspect of the review has been principally Test 5 (Limiting and reversing environmental impacts (see paras 4.2.17-19).
- 7.1.3 This chapter continues with consideration of the health impact assessment work followed by a summary of the findings of the review of the PEIR.

7.2 Assessment of Health Impacts

Context

A Community Impacts Advisory Group has been established by HE, comprising: an external chairperson, members of the LTC team and representatives from each of the local the local authorities potentially affected by the LTC scheme together with Public Health England. It is understood that the intention is for this group to meet regularly to discuss topics which include health and well-being and equalities. As a precursor to the first meeting, HE has indicated (in September 2018) that a standalone Health Impact Assessment (HIA) will be prepared and that the Advisory Group will provide input to the methodology and perhaps scope of the HIA workstream. The review presented here is based on the consultation materials presented by HE in October 2018.

Overview

7.2.2 The PEIR does not contain a standalone assessment of human health impacts, instead taking the approach that the assessment can be carried out via other chapters. The approach taken is described in the LTC Scoping Report in Section 5.5.4: "[...] It is anticipated that effects on human health will be addressed in the People and Communities assessment and that effects reported in other chapters for example, air quality, noise and vibration will be used to inform this assessment." In its Scoping Opinion, the Secretary of State broadly agrees with the approach, noting in Section 3.3.4:

"The Inspectorate notes that it is proposed in paragraph 5.5.4 to consider effects on human health in the People and Communities chapter, to be informed by other chapters including the Air Quality and Noise and Vibration chapters. The Inspectorate has had regard to the information provided in the Scoping Report and has taken into account the nature and characteristics of the Proposed Development and is generally content with this approach. However, the Inspectorate considers that human health effects may also be relevant to soil handling and waste management, which is understood to be assessed within the



'Geology and Soils' and the 'Materials' chapters respectively, and to the Road Drainage and Water Environment chapter."

7.2.3 It is acknowledged that the Scoping Report was published some time ago (October 2017) and that both the scheme and approach to the assessment have developed since that time. However, it considered that the risks posed to the health of community are sufficient to warrant a standalone and proportionate HIA that would provide a coherent, integrated and comprehensive assessment of health impacts, brought together as a single point of reference.

Definition and understanding of human health in the EIA context

7.2.4 Whilst overarching consideration of human health is provided in the People and Communities chapter, the context and background is not clear. Furthermore, a working definition of human health has not been provided in the chapter, which makes it unclear how determinants of health of relevance to the Consultation Scheme have been identified.

Data limitations

7.2.5 There are limitations in data used to understand human health. Health Baseline data at the Local Authority level is not sufficiently detailed to understand nuances of the health baseline. Data should be provided at the Lower Layer Super Output Area (LSOA) level (as committed for the HIA) and the assessment should consider differential impact on specific groups. No deprivation data (key areas of deprivation in Tilbury, Chadwell St Mary, South Ockendon) or understanding of vulnerable groups to be considered is provided.

Engagement

7.2.6 It is not clear how vulnerable or 'hard to reach' groups have been engaged – the elderly, those with disabilities, those who may not be able to read or read English.

Engagement and stress impacts

7.2.7 Potential impacts on human health during construction include stress related to the planning process itself. In this respect an assessment on human health should include how communities have been engaged.

Key health impacts not identified

7.2.8 A key potential impact during operation is the severance of communities from social networks and facilities, and natural capital. Additionally, there is no preliminary Transport Assessment in the PEIR using standard practice methodology which assesses fear and intimidation, pedestrian amenity and delay, which will be key health determinants associated with the scheme.

Recommendations

7.2.9 Given the recent establishment by HE of the Community Impacts Advisory Group whose remit will include topics (and oversight) of the assessments relating to health and well-being and equalities, a watching brief is recommended to ensure



that the scope of the assessment, issues and potential mitigation being appropriately addressed as the assessment work proceeds.

7.3 PEIR-stage Environmental Assessment Methodology

7.3.1 Chapter 5 of the PEIR outlines the approach of each of the environmental topics presented. Each of the chapters, with the exception of Climate, is structured in the same format and approaches each topic consistently. The following therefore provides some background on critical points relevant to all chapters.

Identification of receptors

7.3.2 Identifies receptors and puts them on a scale of Negligible to Very High based on a number of criteria, generally related to scale and perceived importance. The determination of the significance of the receptors was undertaken by the applicant, in the absence of input from local authorities like Thurrock Council should be rectified.

Data limitations

7.3.3 A number of surveys are reported as still ongoing and will input into the environmental assessment at a later date, but have not informed the PEIR. These are surveys that relate to ground investigation, ecological, archaeological, air quality and noise.

Significance of Environmental Effects

7.3.4 The PEIR states that, in the ES, the significance of environmental effects will be assessed using criteria that reflect current best practice, as set out in the EIA Scoping Report, and taking into consideration the Scoping Opinion provided by PINS. It is considered that the Scoping Opinion does not reflect the likely significant environmental effects of the Consultation Scheme and that a new scoping exercise should be undertaken (see Section 8.2 below).

Cumulative Effects

7.3.5 No preliminary assessment of cumulative effects has been provided in the PEIR. The ES proposes to include an assessment of the cumulative effects of the Project, as set out in the EIA Scoping Report, and following the guidance in PINS' Advice Note 17: Cumulative Effects Assessment. A list of developments for inclusion in the assessment of cumulative effects shown be drawn by HE, in consultation with affected local authorities.

7.4 Approach to Mitigation

7.4.1 Specific measures to mitigate adverse environmental effects during the construction phase of the LTC are not described in the consultation documents. Each environmental topic in PEIR Volume 1 concludes with a section on Potential Effects and Mitigation Measures. The measures contained therein are generic approaches to mitigation. Specific mitigation measures are instead proposed to be incorporated within a Code of Construction Practice (CoCP) as part of the Environmental Statement. These mitigation measures will relate to the



construction phase of the project. Provisions relating to operational phase mitigation are discussed at the ends of these sections.

7.5 Environmental impacts of Construction and the CoCP

7.5.1 The consultation material puts a strong reliance on developing a Code of Construction Practice (CoCP) in order to control environmental impacts during construction. No discussion has been identified about designing out the construction impacts from the outset which help to assure consultees that adverse environmental impacts were not only being mitigated, but avoided entirely, where possible. It is recommended that a technical meeting is convened early with the Council to engage over this critical document.

7.6 Summary of review of PEIR environmental chapters

Introduction and review methodology

- 7.6.1 The following table presents a summary of the findings of the review of the PEIR, the details of which are presented in Appendix A. the Red-Amber Green rating which has been used is as follows:
 - Red = needs addressing immediately/requires amendment to Consultation Scheme
 - Amber = further work with Thurrock Council required prior to DCO submission
 - Green = satisfactory

Summary Table

Table 7.1: Summary table of PEIR review

Table 7.1: Summary table of PEIR review			
PEIR Chapter	RAG		
Health impacts:			
No standalone Health Impact Assessment (HIA) is provided as part of the capacitation material, which is a substantial.			
as part of the consultation material, which is a substantial omission, considering the significant health impacts of this			
scheme.			
 Some considerations that would otherwise be made in an HIA are considered in other sections, however there are also key omissions and limitations, including: 			
 -No overarching definition of health is adopted in the report -The appropriate selection of datasets (for example, the exclusion of LSOA level data) 			
-A lack of evidence that 'hard to reach' groups have been engaged with			
-Stress impacts related to engagement are not considered			
Air Quality:			
 A number of potential significant effects are misrepresented or excluded because of flawed assumptions or inconsistencies. For example: 			
-The PEIR has not included an assessment of construction phase traffic effects which may be significant for a scheme like LTC.			



PEIR Chapter	RAG
 -The PEIR has not assessed all relevant road receptors following modelled changes in traffic. -The PEIR does not consider a key pollutant with known health effects, recommended by WHO guidelines (PM_{2.5}) 	
 The PEIR provides standard techniques for mitigating effects such as construction dust, but omits numerous effective techniques that warrant consideration. 	
 Techniques for mitigation during operational stage will only be considered if the ES determines there will be significant effects. It is currently assumed there won't be, so the analysis does not speculate as to what these might be in the scheme. 	;
 Cultural Heritage (including Archaeology): The LTC project should establish a Heritage Panel, involving local authorities like Thurrock Council, to ensure a proactive, consistent and engaged approach to the scheme. The PEIR should acknowledge all appropriate guidance 	
principles – including Historic England's GPA2 and GPA3 principles. The PEIR should consider all relevant effects within its own	
cultural heritage analysis, such as Historic Landscape, and the effects of vibration on the fabric of heritage assets • A study area of 1km is not justified, nor is 100m for collecting	
condition information on designated heritage assets – both areas should be expanded. It is recommended that HE engages proactively with Thurrock	
Council to reduce impacts on the Thurrock Council-owned Coalhouse Fort, an important heritage asset and popular tourist attraction.	
The PEIR needs to extend its assessment to significant non- designated assets, for example those associated with the Grey Goose Farm scheduled monument. The significant many that the significant many states are the same of the s	
There is concern that the sensitive nature of the area of the grave terraces and interface with the grazing marsh is not fully acknowledged with the submitted documentation Intrusive surveye need to be undertaken in order to preparty.	
Intrusive surveys need to be undertaken in order to properly determine the significance of the heritage assets to be impacted. Landscape:	
Landscape:	
 The PEIR should be more explicit on which guidance it is using for its assessment methodology. the PIER's methodology does not clearly set out how levels 	
of sensitivity and magnitude have been defined and how these judgements may be combined within the LVIA to establish significant effects for receptors.	
The LVIA should consider all relevant landscape character area, features, key characteristics, key landscape qualities and key landscape conditions as set out in the Thurrock Landscape Capacity Study. The LVIA should consider all relevant landscape character area, features, key characteristics, key landscape qualities and key landscape conditions as set out in the Thurrock Landscape Capacity Study.	
 The assessment should consider 'distant' viewpoints, including identified strategic and local views. Early indication of operational mitigation proposals would 	
,	



PEIR Chapter	RAG
suggest they may not be adequate or effective.	
Terrestrial Biodiversity:	
The omission of an analysis of temporary loss of functional land potentially used by SPA species during construction means significant effects could have been missed, and furthermore may inflate the compensation areas required as mitigation.	
 The PEIR has not indicated any commitment to delivering a Biodiversity Net Gain in accordance with NPPF 2018, Highways England policy, and local policy The extent of surveys has fallen short of minimum standards 	
 in the case of Barn Owl studies. The effectiveness of recreating particular habitats, including LWS sites, is highly limited in some cases, and it is offered as potential mitigation in the PEIR. This mitigation should be given scrutiny against alternatives. 	
 Marine Biodiversity: The PEIR is limited by its sole reliance, so far, on desk-based studies, and as such the determination of impacts and mitigation are likely to be less accurate and reliable. There is a lack of clarity on the Zone of Influence of the project, and therefore the justification of both the European sites, and the National Sites taken forward for assessment. The PEIR does not provide opportunities for enhancement for marine receptors, as suggested by the NNNPS. 	
 Geology and Soils: The lack of intrusive investigations mean that it is not possible to be sure that HE have considered the environmental implications of worst case scenarios that can only be understood if long-term monitoring is carried out. A minerals safeguarding assessment and PSSR have not been included in the PEIR which are important sources of information that would assist stakeholders. The study area of 250m is insufficient as it may not capture areas outside the buffer that may contain higher risk features. The analysis excludes the potential for leachate and cavity formation in made ground, which are environmental risks that should be considered. 	
 Materials: There is insufficient detail on the possible use of the river and rail for the movement of materials, and the environmental and transport impacts of such a move. Considering the benefits of these modes, they should be seriously considered. The analysis should also include the movements of other suitable materials, plant and equipment, and potentially transport by river/rail. The use of highly sustainable and innovative methods of movements should be appraised, such as the use of clean fuel and hybrid vehicles in the supply chain and on site. The PEIR does not demonstrate how the reuse within the project of materials has been maximised to minimise the 	



need for off-site haulage and handling. The LTC should make a genuine commitment to local sourcing, extending to materials, workers, plant and equipment, where possible. Noise and Vibration: The study area boundary of 300m is not justified - reasoning behind why impacts beyond this distance are unlikely is not explained and should consider the night-time construction activities proposed. The impacts assessment from construction should consider other sensitive receptors beyond dwellings and include schools, hospitals, and so on. A number of methodological issues are present, including, for example: In line with national policy, assessment of impacts associated with the road traffic scheme should also be assigned specifically to LOAEL and SOAEL's defined in PPG. There is no reference to topography data being applied in the modelling used. There is no quantitative description of the number of noise sensitive receptors that could be impacted, which fails to inform Thurrock Council and other stakeholders of the significance of impacts identified. The mitigation options should explore means of designing out adverse noise effects, through for example changes to the vertical alignment or of speed restrictions. People and Communities: The PEIR does not give adequate consideration to the NPPF and the presumption of sustainable development for communities, and especially falls short of demonstrating that the benefits are not significantly outweighed by adverse impacts. The PEIR takes a selective approach to identifying proposals for new employment, residential and leisure development within the local and wider region, and numbers that are provided are not properly evidenced. The PEIR refers to lower life expectancy, higher rates of cardiovascular deaths and worse levels of excess weight, some of which is evidenced and some of which appears to be anecdotal. A number of other issues have been identified related to potential effects and mitigation measures (see relevant section in Appendix A). Road Drainage an			
 The LTC should make a genuine commitment to local sourcing, extending to materials, workers, plant and equipment, where possible. Noise and Vibration: The study area boundary of 300m is not justified - reasoning behind why impacts beyond this distance are unlikely is not explained and should consider the night-time construction activities proposed. The impacts assessment from construction should consider other sensitive receptors beyond dwellings and include schools, hospitals, and so on. A number of methodological issues are present, including, for example:			RAG
Noise and Vibration: The study area boundary of 300m is not justified - reasoning behind why impacts beyond this distance are unlikely is not explained and should consider the night-time construction activities proposed. The impacts assessment from construction should consider other sensitive receptors beyond dwellings and include schools, hospitals, and so on. A number of methodological issues are present, including, for example: -In line with national policy, assessment of impacts associated with the road traffic scheme should also be assigned specifically to LOAEL and SOAEL's defined in PPGThere is no reference to topography data being applied in the modelling used. There is no quantitative description of the number of noise sensitive receptors that could be impacted, which fails to inform Thurrock Council and other stakeholders of the significance of impacts identified. The mitigation options should explore means of designing out adverse noise effects, through for example changes to the vertical alignment or of speed restrictions. People and Communities: The PEIR does not give adequate consideration to the NPPF and the presumption of sustainable development for communities, and especially falls short of demonstrating that the benefits are not significantly outweighed by adverse impacts. The PEIR takes a selective approach to identifying proposals for new employment, residential and leisure development within the local and wider region, and numbers that are provided are not properly evidenced. The PEIR refers to lower life expectancy, higher rates of cardiovascular deaths and worse levels of excess weight, some of which is evidenced and some of which appears to be anecdotal. A number of other issues have been identified related to potential effects and mitigation measures (see relevant section in Appendix A). Road Drainage and Water Environment Key relevant guidance – such as The Environmental Permitting Regulations (2016), PINS Advice Notes (i.e.	• The sour	LTC should make a genuine commitment to local cing, extending to materials, workers, plant and	
 The study area boundary of 300m is not justified - reasoning behind why impacts beyond this distance are unlikely is not explained and should consider the night-time construction activities proposed. The impacts assessment from construction should consider other sensitive receptors beyond dwellings and include schools, hospitals, and so on. A number of methodological issues are present, including, for example: In line with national policy, assessment of impacts associated with the road traffic scheme should also be assigned specifically to LOAEL and SOAEL's defined in PPG. There is no reference to topography data being applied in the modelling used. There is no quantitative description of the number of noise sensitive receptors that could be impacted, which fails to inform Thurrock Council and other stakeholders of the significance of impacts identified. The mitigation options should explore means of designing out adverse noise effects, through for example changes to the vertical alignment or of speed restrictions. People and Communities: The PEIR does not give adequate consideration to the NPPF and the presumption of sustainable development for communities; and especially falls short of demonstrating that the benefits are not significantly outweighed by adverse impacts. The PEIR takes a selective approach to identifying proposals for new employment, residential and leisure development within the local and wider region, and numbers that are provided are not properly evidenced. The PEIR refers to lower life expectancy, higher rates of cardiovascular deaths and worse levels of excess weight, some of which is evidenced and some of which appears to be anecdotal. A number of other issues have been identified related to potential effects and mitigation measures (see relevant se			
 A number of methodological issues are present, including, for example: In line with national policy, assessment of impacts associated with the road traffic scheme should also be assigned specifically to LOAEL and SOAEL's defined in PPG. There is no reference to topography data being applied in the modelling used. There is no quantitative description of the number of noise sensitive receptors that could be impacted, which fails to inform Thurrock Council and other stakeholders of the significance of impacts identified. The mitigation options should explore means of designing out adverse noise effects, through for example changes to the vertical alignment or of speed restrictions. People and Communities: The PEIR does not give adequate consideration to the NPPF and the presumption of sustainable development for communities, and especially falls short of demonstrating that the benefits are not significantly outweighed by adverse impacts. The PEIR takes a selective approach to identifying proposals for new employment, residential and leisure development within the local and wider region, and numbers that are provided are not properly evidenced. The PEIR refers to lower life expectancy, higher rates of cardiovascular deaths and worse levels of excess weight, some of which is evidenced and some of which appears to be anecdotal. A number of other issues have been identified related to potential effects and mitigation measures (see relevant section in Appendix A). Road Drainage and Water Environment Key relevant guidance – such as The Environmental Permitting Regulations (2016), PINS Advice Notes (i.e. 	The behind explain activeThe other	study area boundary of 300m is not justified - reasoning and why impacts beyond this distance are unlikely is not ained and should consider the night-time construction ities proposed. Impacts assessment from construction should consider a sensitive receptors beyond dwellings and include	
 There is no reference to topography data being applied in the modelling used. There is no quantitative description of the number of noise sensitive receptors that could be impacted, which fails to inform Thurrock Council and other stakeholders of the significance of impacts identified. The mitigation options should explore means of designing out adverse noise effects, through for example changes to the vertical alignment or of speed restrictions. People and Communities: The PEIR does not give adequate consideration to the NPPF and the presumption of sustainable development for communities, and especially falls short of demonstrating that the benefits are not significantly outweighed by adverse impacts. The PEIR takes a selective approach to identifying proposals for new employment, residential and leisure development within the local and wider region, and numbers that are provided are not properly evidenced. The PEIR refers to lower life expectancy, higher rates of cardiovascular deaths and worse levels of excess weight, some of which is evidenced and some of which appears to be anecdotal. A number of other issues have been identified related to potential effects and mitigation measures (see relevant section in Appendix A). Road Drainage and Water Environment Key relevant guidance – such as The Environmental Permitting Regulations (2016), PINS Advice Notes (i.e. 	 A nu exan -In lii asso 	mber of methodological issues are present, including, for higher including i	
People and Communities: The PEIR does not give adequate consideration to the NPPF and the presumption of sustainable development for communities, and especially falls short of demonstrating that the benefits are not significantly outweighed by adverse impacts. The PEIR takes a selective approach to identifying proposals for new employment, residential and leisure development within the local and wider region, and numbers that are provided are not properly evidenced. The PEIR refers to lower life expectancy, higher rates of cardiovascular deaths and worse levels of excess weight, some of which is evidenced and some of which appears to be anecdotal. A number of other issues have been identified related to potential effects and mitigation measures (see relevant section in Appendix A). Road Drainage and Water Environment Key relevant guidance – such as The Environmental Permitting Regulations (2016), PINS Advice Notes (i.e.	the rTher sens infor signiThe adve	nodelling used. e is no quantitative description of the number of noise itive receptors that could be impacted, which fails to m Thurrock Council and other stakeholders of the ficance of impacts identified. mitigation options should explore means of designing out irse noise effects, through for example changes to the	
 The PEIR does not give adequate consideration to the NPPF and the presumption of sustainable development for communities, and especially falls short of demonstrating that the benefits are not significantly outweighed by adverse impacts. The PEIR takes a selective approach to identifying proposals for new employment, residential and leisure development within the local and wider region, and numbers that are provided are not properly evidenced. The PEIR refers to lower life expectancy, higher rates of cardiovascular deaths and worse levels of excess weight, some of which is evidenced and some of which appears to be anecdotal. A number of other issues have been identified related to potential effects and mitigation measures (see relevant section in Appendix A). Road Drainage and Water Environment Key relevant guidance – such as The Environmental Permitting Regulations (2016), PINS Advice Notes (i.e. 			
for new employment, residential and leisure development within the local and wider region, and numbers that are provided are not properly evidenced. • The PEIR refers to lower life expectancy, higher rates of cardiovascular deaths and worse levels of excess weight, some of which is evidenced and some of which appears to be anecdotal. • A number of other issues have been identified related to potential effects and mitigation measures (see relevant section in Appendix A). Road Drainage and Water Environment • Key relevant guidance – such as The Environmental Permitting Regulations (2016), PINS Advice Notes (i.e.	• The and community the bin impa	PEIR does not give adequate consideration to the NPPF the presumption of sustainable development for munities, and especially falls short of demonstrating that benefits are not significantly outweighed by adverse cts.	
cardiovascular deaths and worse levels of excess weight, some of which is evidenced and some of which appears to be anecdotal. • A number of other issues have been identified related to potential effects and mitigation measures (see relevant section in Appendix A). Road Drainage and Water Environment • Key relevant guidance – such as The Environmental Permitting Regulations (2016), PINS Advice Notes (i.e.	for n withi prov	ew employment, residential and leisure development in the local and wider region, and numbers that are ided are not properly evidenced.	
potential effects and mitigation measures (see relevant section in Appendix A). Road Drainage and Water Environment Key relevant guidance – such as The Environmental Permitting Regulations (2016), PINS Advice Notes (i.e.	card some anec	ovascular deaths and worse levels of excess weight, e of which is evidenced and some of which appears to be dotal.	
Key relevant guidance – such as The Environmental Permitting Regulations (2016), PINS Advice Notes (i.e.	pote secti	ntial effects and mitigation measures (see relevant on in Appendix A).	
 Advice Note 18 regarding the Water Framework Directive) and The Land Drainage Act (1991) – have not been reference in this section. The PEIR does not make it clear if the EIA will be underpinned by a whole system water balance approach 	 Key Pern Advig and refer The 	relevant guidance – such as The Environmental nitting Regulations (2016), PINS Advice Notes (i.e. ce Note 18 regarding the Water Framework Directive) The Land Drainage Act (1991) – have not been ence in this section. PEIR does not make it clear if the EIA will be	



PEIR Chapter	RAG
 The PEIR lacks important information on existing flood 	
defences and their condition	
Climate:	
The United Kingdom Climate Projections 2018 (UKCP18) have been released. The scenario used within the assessment will need to be agreed with the LPA as the high emissions scenario at the 50% probability level using UKCP09 is no longer applicable. In accordance with IFMA arridance (FIA Cuide to Climate).	
 In accordance with IEMA guidance 'EIA Guide to Climate Change Resilience and Adaptation', the in-combination effects of climate change with the likely significant impacts of the proposed development should be assessed. It is unclear on the scope of Greenhouse Gases to be assessed. 	



8 The DCO Process and Adequacy of Consultation

8.1 Introduction

8.1.1 This chapter considers the DCO process, incorporating the environmental impact assessment, together with a commentary on the adequacy of consultation.

8.2 DCO process

- 8.2.1 In relation to the DCO process, and related EIA work, which has been carried out to date, there are three areas of potential concern which should be highlighted at this stage, as follows:
 - Changes to the application boundary;
 - Changes to the scheme; and
 - Reporting the effects of transport and traffic.

The application boundary

- 8.2.2 In the Scoping Opinion (December 2017), the Secretary of State for Communities and Local Government provided his views on scoping the environmental effects based on the scheme that was submitted at the time. The area covered by the application 'red line' boundary for the Consultation Scheme has significantly increased, predominantly in the Borough from 12.76 to 21.45 square km equating to an increase of approx. 68% from that which was presented in the HE's Scoping Report and upon which the Scoping Opinion is based.
- 8.2.3 The map extract (Plate 8.1) below shows the application boundary for the scheme as it existed at the time of the publication of the Scoping Report in red, the application boundary which has been used for the Consultation Scheme is shown in blue.
- 8.2.4 Whilst is it acknowledged that there is a need for flexibility, and the Scoping Opinion notes this, section 2.3.15 of the Opinion also notes that "....if the Proposed Development changes substantially during the EIA process and prior to submission of the application the Applicant may wish to consider requesting a new scoping opinion". This point is particularly important given the recent changes to the EIA Regulations which place a greater emphasis on the content of Scoping Opinion. Regulation 14(3)(a) of The Infrastructure Planning (Environmental Impact Assessment) Regulations 2017 (SI 2017 No.572) states that "...the environmental statement... must, where a scoping opinion has been adopted, be based on the most recent scoping opinion adopted (so far as the proposed development remains materially the same as the proposed development which was subject to that opinion)".
- 8.2.5 Given the increase in area covered by the Consultation Scheme, it is suggested that the EIA Scoping Exercise was undertaken prematurely as noted in Para 4.9 of PINS Advice Note 7: Environmental Impact Assessment: Process, Preliminary



Environmental Information and Environmental Statements, states that "..Applicants should consider carefully the best time to request a scoping opinion. In order to gain the most benefit, Applicants should consider requesting the opinion once there is sufficient certainty about the design of the Proposed Development and the main design elements likely to have a significant environmental effect."

PANGTER

District

Operation

Ope

Plate 8.1: DCO application boundaries: Consultation Scheme (blue line) and LTC scheme which was the subject of EIA Scoping Opinion

Scheme changes

- 8.2.6 A short exercise has been undertaken to review the LTC scheme which was the subject of the Scoping Opinion and compare this with the Consultation Scheme. It is considered that there have been several significant changes to the LTC scheme since the publication of the Scoping Opinion, as follows:
 - 1. **Removal of Tilbury Link Road from the Consultation Scheme**: the LTC Scoping Report cited the purpose of the link road as being to



"improve traffic flow and provide an alternative route for HGVs" (p. 38) as well as having the potential to offer substantial local benefits to the Borough. This removal of the road is considered to be material and likely to give rise to new or a change in environmental effects identified in the Scoping Opinion.

- 2. **Reconfiguration of A13 Junction**: the LTC junction with the A13 has been significantly altered, shifting the bulk of the land required closer to the north-east of Grays. There is also additional land-take east of the A13 junction and provision for the Rectory Road Diversion. This change is considered to be material and likely to give rise to new or a change in environmental effects identified in the Scoping Opinion.
- 3. Relocation of pylons and accommodation of Overhead Lines (OHLs): additional land has been identified for the accommodation of relocated OHLs and associated pylons required by the Consultation Scheme. As OHLs can have significant impacts on landscape and visual amenity, this change is considered to be material and likely to give rise to new or a change in environmental effects identified in the Scoping Opinion.
- 4. **Rest and Services Area (RaSA) at Tilbury Junction (East Tilbury)**: the provision of the RaSA at Tilbury Junction, discussed in section 5.4 of this report, is an addition to the scheme covering a substantial area of land in the East Tilbury area. The addition of the RaSA is considered to be material and likely to give rise to new or a change in environmental effects identified in the Scoping Opinion.
- 5. Additional land-take around East Tilbury: areas around East Tilbury have been included in the new scheme in order to accommodate areas, particularly, for Potential Relocation site for the Translocation of Protected Species, and a further large unidentified area. The addition of this land is considered to be material and likely to give rise to new or a change in environmental effects identified in the Scoping Opinion.

Reporting the effects of transport and traffic

- 8.2.7 The Scoping Opinion states at para 3.3.2: "...while the structure of the ES remains for the Applicant to decide, the information that would be expected to appear in a Transport chapter must be provided in the ES. The ES must demonstrate where the information gathered as part of the traffic assessment has been applied to other assessments within the ES. The absence of a Transport chapter, supported by a Transport Assessment, has been noted by Essex County Council (ECC), the London Borough of Havering (LBH), and Thurrock Council (TC). The Inspectorate considers that these concerns should be addressed."
- 8.2.8 The PEIR addresses certain aspects relating to the effects of traffic and transport (eg PRoW severance, road user impacts and driver stress are considered in the "People and Communities" chapter) however, as it is preliminary in nature, it is difficult to determine if the information gaps relating to this topic in the PEIR are omissions or due to lack of information at this stage. It is recommended that details are sought from HE as per the requirements of para 3.3.2 of the Scoping Opinion.



Recommendation

8.2.9 Overall, it is considered that the increase in area covered by the application boundary and the changes to the scheme since scoping are material and likely to give rise to new or different environmental effects as identified in the Scoping Report. For this reason, it is considered that the Consultation Scheme, or any updated scheme, should undergo a further scoping exercise to ensure that all potential likely significant environmental effects are identified and that any Scoping Opinion will reflect the scheme for which consent is being sought.

8.3 Adequacy of consultation

Overview

- 8.3.1 This section examines factors which the Council may wish to consider in relation to determining the adequacy of this round of formal consultation.
- 8.3.2 On submission of the DCO application, the Council will be requested by the Planning Inspectorate to provide an adequacy of consultation statement. This exercise will require the Council to review the HE's Consultation Report and provide a statement as to whether or not HE has complied with sections 42, 47 and 48 of the 2008 PA which relate to the duty to consult relevant local authorities and other statutory consultees, the local community as well as publicising the application.
- 8.3.3 Para 7.1 of PINS Advice Note 2: The role of local authorities in the development consent process, Feb 2015, relates to concerns about the pre-application consultation:
 - "If members of the public raise issues or concerns about the quality of a developer's consultation during the preapplication stage, the Planning Inspectorate will advise them to contact their local authority. Relevant local authorities will be invited to submit an adequacy of consultation (AoC) representation.... If they wish, local authorities can append any correspondence received about a developer's consultation from members of the public or others to the AoC representation if they consider it could be useful to the SoS's decision about whether or not to accept the application for examination."
- 8.3.4 At this pre-application stage, if there is sufficient cause for concern about the adequacy of consultation, the Council may wish to contact PINS top seek corrective action.

Importance of consultation

- 8.3.5 Consultation is an essential element of the DCO process. In addition, as noted in section 4.5 above, HE's Strategic Business Plan, October 2017 includes stakeholder consultation as a means of improving its planning process "...we will improve our planning for the next decade and beyond. This will mean:
 - Taking a more responsive and coherent approach to planning one that is better understood by our customers, staff, suppliers and partners



- Giving stakeholders more of a say in how we develop the network at a national, route and local level
- Exploring new and better ways to stimulate growth
- Encouraging innovation, especially to exploit the benefits of vehicle and roadside technology
- Ensuring our customers have more of a voice in determining investment priorities and how work is delivered
- Providing for the needs of cyclists, pedestrians and others who walk or ride on, near or across the network."
- 8.3.6 Test 7, set out in chapter 4, seeks to determine whether the consultation which has been undertaken is adequate and appropriate. The factors to be considered here are likely to be in relation to:
 - SoCC;
 - Consultation materials; and
 - Equalities and engaging with harder to reach groups.
- 8.3.7 It is understood that the Council has compiled information in relation to these factors and will present its case directly to HE. It should be noted that, in relation to equalities and engaging with harder to reach groups, the volume of information being consulted upon, much of which is technical in nature, is likely to prove a challenge for many sectors of the community to engage fully in the statutory consultation.



9 Recommendations and Next Steps

9.1 Recommendations

9.1.1 A large number of recommendations is presented in this report, the intention is that these should be collated, agreed with the Council and used as a checklist to ensure that the Council's concerns are addressed as the LTC design and assessment work progresses.

9.2 Next Steps

- 9.2.1 The nature of the DCO process is to encourage close and meaningful engagement with the promoter as the design proceeds. A programme of engagement with HE is suggested as the next steps in the process, which it is recommended should cover the following key areas:
 - Emerging Local Plan and delivering growth;
 - Option testing/traffic modelling;
 - Treatment of northern portal;
 - Specific aspects including: Tilbury Link Road, Junctions, Motorway Rest Area, passive provision for potential future development;
 - Health and environmental impacts;
 - Construction phase works and effects, including off- and on-site enabling works, and related mitigation (including the Code of Construction Practice); and
 - Securing local benefits.
- 9.2.2 It is anticipated that the above will be used as a reference to inform the on-going technical meetings being held with the HE team.

9.3 Potential Effects on Council Operations

- 9.3.1 One final element which requires consideration as a next step is in relation to the effects of the LTC scheme on the Council's day to day operations, particularly in relation to public sector resource spending. Such matters might include:
 - Traffic management and controlling rat-running;
 - Waste collection/road sweeping;
 - Additional pressures on Council's social services;
 - Controlling and designing for crime.
- 9.3.2 In the first instance, it is suggested that the Council may wish to consult with other local authorities which may have experienced similar works and potential effects and draw upon that experience.



Appendix A Review of LTC PEIR

A.1 Introduction

A.1.1 This appendix sets out a review of the PEIR topic chapters.

A.2 PEIR Chapter 6: Air Quality

Air quality modelling

A.2.1 The modelling has been undertaken in accordance with DMRB procedures which identify affected roads as where there is a change in traffic of more than 1,000 AADT. Even using these criteria, the PEIR has not assessed all road links/receptors where this change occurs (Para 6.3.18) and therefore there may be locations which have significant impacts that have not been assessed, which limits the ability of Thurrock Council and other stakeholders to fully understand the significance of effects of the proposal.

Measurement of pollutant concentrations

A.2.2 The traffic data has only been considered where the change is more than 1,000 Annual Average Daily Traffic (AADT) (and presumably the same methodology will be used for the ES). This is higher than the thresholds advised by the Institute of Air Quality Management (IAQM) in Land-Use Planning & Development Control: Planning For Air Quality which are 500 AADT outside of an AQMA and 100 AADT inside for considering when an assessment is necessary. Changes of these magnitudes could lead to significant changes in pollutant concentrations especially if combined with greater changes on adjacent roads. By not considering smaller changes, the assessment has not complied with Paragraph 5.11 of the NNNPS regarding impacts on AQMAs, and fails to fully inform Thurrock Council and other stakeholders.

AQS Objectives

A.2.3 In the answer to the NNNPS requirement 5.7, Table 6.3 it is stated that a definitive judgement on significance has not been undertaken as it would require an assessment of all locations which are likely to exceed AQS Objectives, and not just worst case locations (i.e. the locations that have been assessed in the PEIR). Worst case locations should also include those locations that are likely to exceed AQS Objectives and therefore the PEIR is deficient in the assessment of significance that has been provided.

Changes thresholds

A.2.4 The proposed significance criteria for the assessment is also flawed in that it allocates a threshold of the number of receptors affected for small and medium changes below which the change would not be considered significant, i.e. there can be 9 medium changes, 29 small changes and an infinitive number of imperceptible changes where the objective is exceeded, and the scheme would be judged not to be significant. By applying the same number thresholds to all Highways England schemes there is potentially an inconsistency in the allocation of significance between different schemes with different numbers of receptors, which may fail to inform Thurrock Council and other stakeholders.



PM_{2.5} concentrations and the Clean Air Strategy

A.2.5 The PEIR has not considered changes in PM_{2.5} concentrations and instead has related the likely impact of the changes in PM_{2.5} concentrations to changes in PM₁₀. The justification for this is that PM_{2.5} concentrations are likely to be well below the current objective of 25 μg/m³. This does not take into account the World Health Organisation guideline value of 10 μg/m³. The draft Clean Air Strategy published for consultation in May 2018 by Defra stated that: We will reduce PM2.5 levels in order to halve the number of people living in locations where concentrations of particulate matter are above 10 μg/m³ by 2025. Given this aim, and the known health effects of PM_{2.5}, it is considered that the PEIR is deficient in not considering this pollutant explicitly against the WHO guideline value and this needs to be undertaken for the ES. For Thurrock Council, this means the information provided does not contain a key component of analysis that could affect air quality in the Thurrock area.

Nitrogen and acid deposition

A.2.6 Only the change in NO_x concentrations is provided at sensitive ecological receptors; there is no data provided on nitrogen or acid deposition at the receptors which is a significant omission. At Cobham Woods SSSI, Shorne and Ashbank Wood SSSI, Hailing to Trottiscliffe Escarpment SSSI the increase in NO_x concentrations is very much larger than 1% of the assessment level. Without the corresponding increase in nitrogen and acid deposition at these sites it is not possible to make a correct assessment of the likely significant effects of the scheme, which fails to inform Thurrock Council and other stakeholders.

NO_x concentration inconsistency

A.2.7 The increase in NO_x concentration is compared to a threshold value of 0.4 μ g/m³ which is inconsistent to the generally accepted threshold of significance of 1% of the assessment level, i.e. 1% of 30 μ g/m³ is 0.3 μ g/m³. Inconsistency with such thresholds makes it harder for Thurrock Council and other stakeholders to form informed opinions based on data that can be compared to accepted standards and other schemes.

Construction phase traffic effects on air quality

A.2.8 No assessment of construction phase traffic effects has been carried out in the PEIR. For the majority of schemes increases in construction traffic, when averaged over a full calendar year, are normally not significant. However, given the extent of the scheme this may not be the case for the LTC and therefore the PEIR would appear deficient in this regard. A full assessment of construction phase traffic will be necessary in the ES to inform the Council and other stakeholders of the full extent of effects across the 7-year construction phase of the scheme.

Model Verification – annualization of monitoring data

A.2.9 Defra TG(16) guidance require that the model traffic year, monitoring data year and meteorological data year are all the same. The PEIR modelling has been verified using 2016 traffic data and meteorological data, but monitoring data from a variety of years. It is claimed that where the data is not from 2016, it has been annualised in accordance with TG(16) Box 7.9. This procedure is for annualising part year data to a full year. It does not translate the data from one year to another (Paragraph 6.3.10



says that the HE monitoring data is from 2013 - 2017), and there is no accepted procedure for doing this. The model verification is therefore flawed as it does not compare actual monitored data from the same year as the traffic and meteorological data. It needs repeating using the correct procedures. As the model verification is fundamental to the prediction of pollutant concentrations it calls into doubt the predictions made in the PEIR.

Model Verification – model verification factor

A.2.10 The resultant model verification factor is also unreasonably high for two of the 13 verification zones (7 and 10) which indicates that the model is not performing very well in these locations.

Adjustment factors for NO_x and NO₂ concentrations

A.2.11 Background concentrations of NO₂ have been adjusted by comparing monitored background NO₂ concentrations will Defra predictions. The same adjustment factor has been applied to background NOx concentrations. As NO_x and NO₂ relationships differ, a separate adjustment factor should have been applied to the NO_x background concentrations, not the same one as for NO₂.

HE Guidance Notes

A.2.12 All the HE quoted guidance notes (IANs) are out of date when compared to the latest vehicle emission factors issued by Defra. Paragraph 6.3.43 states that updated speed band emission factors have been used, but as an update to IAN 185/15 has not been published by HE it is unclear what has been done. Additionally, paragraph 6.3.44 states that future uncertainty in vehicle emission factors has been accounted for by undertaking a LTT gap analysis. The procedure for this is described in IAN 170/12v3 published in November 2013. From page 5 of IAN 170/12v3 it is clear that there was an intention to update the IAN as it was effectively out of date, which has not been done. It therefore appears that out of date guidance has been used to correct the assessment made by following out of date guidance.

NO₂ concentrations at human health receptors

A.2.13 The results of the modelled annual mean NO₂ concentrations at human health receptors in Thurrock is that they are either predicted to increase by an imperceptible amount or decrease where the objective is exceeded. However, these results should be seen in the context of the deficiencies and omissions in the modelling.

Mitigation

- A.2.14 The only reference to specific mitigation in the Chapter 6 of the PEIR is in relation to construction dust emissions and Non-Road Mobile Machinery and standard mitigation measures are proposed for these activities. No reference is made to additional mitigation measures that could be adopted such as all deliveries by Euro VI compliant HDVs; all construction traffic to be Euro 4 petrol/Euro 6 diesel, the use of freight consolidation or the provision of transport for construction workers etc.
- A.2.15 If the results of the ES are the same as for the PEIR for the operational effects, HE do not intend to provide any specific air quality mitigation for the project. In paragraph 6.6.51 it is stated that: 'The preliminary air quality assessment undertaken here suggests that the Project is unlikely to require air quality-specific mitigation...' and 'If



the full detailed assessment predicts a significant impact, mitigation will be required as part of a Scheme Air Quality Action Plan'. This suggests that if there are no significant impacts predicted in the ES, then no operational traffic mitigation will be provided. Furthermore, unless the project provides specific commitments to mitigation measures in the design, e.g. the provision of electric vehicle charging points, then HE are not intending in providing them.

A.3 PEIR Chapter 7: Cultural heritage

A.3.1 The review of this topic has been spilt up to cover: the surface historic environment (in this section); and archaeology (in the following section).

Harm to historic environment

A.3.2 Throughout the PIER, it is concluded that the business case for the route as shown at present will outweigh any harm to the historic environment. This conclusion is not evidence based and implies an inflexible approach which disregards heritage implications. A distinction between hypothesis and conclusions should be made within future reports.

Historic landscapes

A.3.3 The report correctly explains that there are expected to be interrelationships between the potential effects on cultural heritage and other disciplines reported on in the PIER. Whilst this is accurate, it is important that aspects such as the analysis and interpretation of historic landscapes is considered within both the Cultural Heritage and Landscape chapters to better inform the conclusions of each discipline. Similarly, potential impacts of noise and vibration must also be analysed and interpreted within the heritage section given these have the potential to alter how we experienced and interpret heritage assets - as well as potentially cause damage to their fabric in the case of vibration. This approach is supported by Historic England's GPA3 – Note 3 (Second Edition) The Setting of Heritage Assets.

Heritage Panel

A.3.4 Highways England is advised to work in partnership with all relevant local planning authorities and consider forming a dedicated heritage panel to ensure a proactive, consistent and engaged approach to the scheme. This is important when agreeing the correct methodology as well as considering heritage assets on, or near, district boundaries. Further to this, it is important that meetings regarding heritage should include heritage representatives from all relevant stakeholders including Historic England and neighbouring authorities. On occasion, it may also be fortuitous to include representatives from landscape and other disciplines.

Methodology - national guidance

A.3.5 With regards to methodology, the PIER does not appear to reference nationally recognised guidance relating to heritage such as Conservation Principles, GPA 2 – Managing Significance in Decision Taking in the Historic Environment or GPA 3 – The Setting of Heritage Assets.



Methodology – appropriateness of study area

A.3.6 The PIER has opted for a 1km study area surrounding the site and states that the appropriateness of this was demonstrated by cross referencing a preliminary Zone of Theoretical Visibility and recorded heritage assets. No evidence has been seen to-date to evidence this conclusion and as such the appropriateness of this conclusion cannot be verified. Unless it can be demonstrated otherwise a 2km study area is considered more appropriate. It is also noted that the Figures 7.1 and 7.2 in Volume 3 referenced in Volume 1 which show the locations of designated and non-designated heritage assets was not issued to Place Services and as such has not been assessed.

Further information required

A.3.7 In relation to further information required, a 100m study area for collecting condition information on designated heritage assets is not considered wide enough. It is also important to note that interior inspections of many buildings will be required at an early stage of the assessment to better understand direct and indirect impacts upon these heritage assets. This is important to allow for the condition of properties to be fully understood so that conclusions are accurate and reliable as well as to assess the impact of the proposed from interior spaces (views and noise). One such indirect impact will be the requirement for secondary glazing to historic properties due to noise implications upon residents and this impact this will have upon the significance of these assets. This impact must be identified and assessed within future reports. A Level 3 Building Recording, in accordance with Historic England's Guidance, must be provided at an early stage for all designated heritage assets proposed for demolition so that their special interest can be fully understood.

Coalhouse Fort and Tilbury Fort

- A.3.8 Coalhouse Fort is located 4km to the east of Tilbury Fort. Built in 1867–1874, the fort was part of the defence against the potential threat of French invasion. It is listed as a scheduled monument and is owned by the Council. Coalhouse Fort is a Scheduled Ancient Monument, an important heritage asset and popular tourist attraction. The fort is included in the Heritage at Risk Register and the area adjacent to the fort is an open space recreational area and the surroundings support rare botanical species, wildlife and birdlife.
- A.3.9 It is understood that the Council is considering opportunities to develop Coalhouse Fort into an events facility and visitor attraction and has been awarded funding to assist with the preparation of a business plan.
- A.3.10 The Consultation Scheme is likely to give rise to significant adverse effects and is contrary to the Policy CSTP24 of the Council's adopted Core Strategy committed to preserving or enhancing the historic environment at Tilbury Fort and Coalhouse Fort.
- A.3.11 It is recommended that HE engages proactively with the Council on scheme design changes which need to be made to remove the significant adverse effects on this asset.



A.4 PEIR Chapter 7: Cultural Heritage (Archaeology)

Scheduled Monument of Grey Goose Farm

- A.4.1 Within the Borough, the Historic Environment Record shows the proposed route of the Consultation Scheme as affecting a large area of archaeological deposits extending from Stifford Clays Road, south to the area between West and East Tilbury. This comprises a large complex of probably related archaeological sites, of multi-period date, known from aerial photograph, which includes the Scheduled Monument of Grey Goose Farm at its northern end. This Scheduled Monument comprises extensive complexes of features recorded from aerial photos and is the largest Scheduled Area within the Borough. A large part of this nationally important monument will be destroyed by the proposed scheme along with a significant proportion of the remainder of the non-designated assets associated with it. The level of assessment needs to define the significance of not just the Scheduled Monument, but also other elements of the complex that may be of national significance, as well as understanding how the whole complex is or is not related.
- A.4.2 For this reason, it is considered that the analysis lacks the integral consideration of the interaction of these non-scheduled and scheduled heritage elements. These cropmark complexes have been interpreted as multi-period landscapes from the prehistoric through to the early medieval period.

Gravel terrace deposits

A.4.3 There is concern that the sensitive nature of the area of the grave terraces and interface with the grazing marsh is not fully acknowledged with the submitted documentation. The route of the Consultation Scheme will also cut through the highly sensitive gravel terraces and former historic grazing marsh on the northern side of the Thames. This area contains important deposits dating from the Palaeolithic through to the modern day. It is essential that the significance of the historic environment assets and deposits within this area and the impact of the proposed scheme on these is understood to allow the inspector to make an informed decision.

Baseline information limitation

A.4.4 Joint discussions on cultural heritage have taken place with Highways England, Historic England and ECC historic environment advisors at which the need for an appropriate level of assessment to ensure that the significance of, and impact on, the historic environment is fully understood. The PEIR document identifies that a programme of desk-based assessment is to be undertaken to assess the extent and significance of the historic environment assets. In addition to the desk-based assessment, a programme of aerial photographic assessment has been commissioned. Similarly, specialists in geo-archaeology, Palaeolithic and military specialists are to be commissioned. This is fully supported and will help to obtain a basic baseline of the heritage data, however, it is unlikely that this will provide enough detail to assess the significance of the heritage assets.

Setting of significant non-designated assets

A.4.5 The PEIR states that only the setting of designated assets such as listed buildings and Scheduled Monuments will be assessed, however, it is recommended that this



should be extended to assessing the setting of significant non-designated assets such as the long mortuary enclosure and other enclosures within the cropmark complex which may be of a similar importance.

Future consultation

- A.4.6 As part of the future consultation by HE or its consultants it is recommended that joint meetings with the heritage advisors both from national and local authority bodies takes place. This would ensure a consistent approach to understanding the historic environment implications of the scheme. Previous discussions with the LTC consultants have identified concerns that an appropriate assessment is to be undertaken. The implications have been that the proposed assessment methodology would use a minimal level of intrusive survey to assess the significance of the heritage assets to be impacted, which is regarded as deficient to provide an appropriate level of understanding of the impact of the scheme.
- A.4.7 Without the trial trenching it is very difficult/if not impossible in some cases to provide a date for the deposits identified, especially from aerial photography, or the complexity of the surviving archaeology. By undertaking trial trenching both the date can be defined, and the extent and complexity of the deposits can be understood. This allows an informed understanding of the significance of the assets identified, their importance, and the potential cost if these have to be recorded due to the proposed scheme (i.e. by open area excavation).

A.5 PEIR Chapter 8: Landscape and Visual Impacts

Assessment methodology

A.5.1 It is not clear which guidance the assessment will follow, stating that both the Design Manual for Roads and Bridges Volume 11, Section 3, Part 1 and associated Interim Advice Notes 135/10 and the Guidelines for Landscape and Visual Impact Assessment 3rd Edition will both be considered. As the project is a road scheme the applicant should undertake a IAN 135/10 Detailed Assessment but they should make it clear where they deviate from this approach or where parts of the assessment is based on GLVIA3.

Determining receptors and the significance of effects

A.5.2 The methodology set out within the PIER does not clearly set out how levels of sensitivity, magnitude (nature of change) have been defined and how these judgements may be combined within the LVIA to establish the likely level of significant effects for each receptor. It is not clear how HE has selected receptors, but if the assessment is based on a narrow 2km study area, more distant receptors may be missed. The PEIR is not clear about what receptors are located within the 5km study area and if these are scoped in or out of the assessment.

Engagement on key issues

A.5.3 The PIER does not clearly state which parties have been or will be consulted on the developing design of the LTC, the assessment methodology, extent of study area, likely effected landscape and visual receptors.



Other landscape considerations

A.5.4 Potential effects on National Character Areas, Marine Character Areas, Special Landscape Areas (Mardyke Valley and Langdon Hills), landscape features and tranquillity have not been set out in the PIER. The LVIA should consider all relevant landscape character area, features, key characteristics, key landscape qualities and key landscape conditions as set out in the Thurrock Landscape Capacity Study.

Engagement on receptors

A.5.5 Visual effects should be assessed for receptors within 5 km of the proposed development, including 'distant' viewpoints including from the settlements of Mucking, Orsett and Bulphan, strategic and local views as covered under Policies PMD2, CSTP23, CSTP28 and those listed in Paragraph 8.3.13 of the PIER. The Applicant should consult with Thurrock Council on which visual receptors to include or 'scope' out of the LVIA.

Mitigation

A.5.6 Early indication of mitigation proposals would suggest they may not be adequate or effective in the operation phase. At this early consultation stage and not knowing the full extent of likely landscape and visual effects, it is difficult to determine if the proposed mitigation is sufficient or not. Mitigation to reduce the likely effects of the operational proposed development on landscape and visual receptors along with any proposed off-site landscape should be clearly stated. The current proposals focus on a narrow corridor following the scheme route. Mitigation should directly respond to specific landscape or visual effects of the proposed development and this may result in mitigation extending beyond 2km of the route.

Future engagement on landscape mitigation

A.5.7 It is recommended that HE should work closely with its landscape and ecological consultants to design a suitable mitigation scheme, actively engage with land owners through their community engagement teams. Mitigation proposals should be informed by Thurrock Council Landscape Capacity Study (2005) (relevance Landscape Character Types/Areas), A landscape Strategy for Thurrock 2002-2017, Greengrid Strategy and the Green Infrastructure Plan (2006) in accordance with Policy SSO12. Proposed mitigation and off-site landscape proposals should integrate with the Land of the Fanns Landscape Partnership projects and GreenArc partnership, helping to deliver objectives of their Landscape Management Plan or projects.

A.6 PEIR Chapter 9: Terrestrial Biodiversity

Potential significant effects missed and resultant inflation of land requirement

A.6.1 The PEIR does not identify the potential construction impact from temporary loss of functional land potentially used by SPA species during construction. There is also potential for the Habitats Regulations Assessment to conclude likely significant effects to the Thames Estuary and Marshes SPA, and further compensatory habitat provision may be required during construction phase, which could result in a greater land requirement in the Thurrock area and others.



Biodiversity Net Gain

A.6.2 No commitment has been made within the proposed mitigation for the provision of Biodiversity Net Gain. To comply with the NPPF 2018, Highways England policy, and local policy, the scheme will need to demonstrate Biodiversity Net Gain. The scheme should ensure ecological, landscaping, and flood compensation areas contain high quality habitats which are appropriate for the locality, and Thurrock Council and other stakeholder should be consulted on the appropriateness of these.

Tunnelling material and Goshems Farm

A.6.3 It appears excavated tunnelling material may be placed on the north bank of the River Thames. Further information is required to support the idea that this the most appropriate place for the disposal of excavated tunnelling material next to the option of transport the excavated material elsewhere, such as in Crossrail and Wallasea Island RSPB reserve examples. Including this in the analysis would provide the Council and other stakeholders with some assurance that other options for the disposal of excavated material had been considered, which could produce a more sustainable outcome for terrestrial biodiversity.

Impacts on Barn Owls

A.6.4 Barn owls survey undertaken only occurred up to 500m from the application boundary. This is contrary to industry standard of 1.5 km. Traffic collisions are known to result in the depletion of local breeding populations within 1.5 km of a major trunk road causing the permanent loss of breeding barn owls within 3 km wide corridors. The survey approach taken for LTC is likely to result in an underestimate of impacts to the population within Thurrock, and therefore inadequate measures to mitigate and compensate for impacts.

Thames Terrace Grassland habitat

A.6.5 The development of the Consultation Scheme will result in the loss of Thames Terrace Grassland, a unique habitat only found in south Essex, which supports a diverse invertebrate assemblage. Loss of this habitat, some of which from within the non-statutory designated site Low Street Pit LWS, will deplete this locally important habitat. As permanent mitigation, it is proposed to replace this habitat elsewhere but given the specific environmental requirements for this habitat to form, over nutrient-poor sand and gravel substrates¹⁶, successful recreation may be difficult to achieve. Further information should be provided to the Council and other stakeholders to give assurance of this approach, and that alternatives have been considered.

9.4 PEIR Chapter 10: Marine Biodiversity

Desk study survey data used in PEIR

A.6.6 The Marine Biodiversity chapter is informed by a desk study only, and it is proposed that a suite of surveys and more detailed desk-studies will inform the ES. This PIER chapter therefore does not provide as much up front information as other PIER chapters, and as such the determination of impacts and mitigation are likely to be less

¹⁶ Buglife (2013) The state of brownfields in the Thames Gateway



accurate and reliable for Thurrock Council and other stakeholders to effectively engage with.

Conservation of Habitats and Species Regulations 2017

A.6.7 Reference is made in Table 10.1 to the Conservation of Habitats and Species Regulations 2010, where the most up to date regulations are from 2017. This error should be corrected to provide assurance to the Council and other stakeholders that the most relevant guidance/ legislation is being considered.

Zone of Influence – International/ European Designated Sites

A.6.8 There is a lack of clarity on the Zone of Influence of the project for marine biodiversity, and therefore the justification of the European sites taken forward for assessment. It is typically expected that a source receptor pathway justification be provided. More detail should be provided in the baseline determination section to allow the Council and other stakeholders to comment and agree method.

Zone of Influence – National Designated Sites

A.6.9 There is a lack of clarity on the Zone of Influence of the project for marine biodiversity, and therefore the justification of the National Sites taken forward for the assessment. The assessment should use the Natural England Impact Risk Zones to select Sites of Special Scientific Interest to be taken forward for assessment. More detail should be provided in the baseline determination section to allow the Council and other stakeholders to comment and agree method.

PEIR commitments

A.6.10 Table 10.2 identifies the requirements of the National Networks National Policy Statement (NNNPS). It states that the *PEIR identifies the opportunities taken to protect and enhance biodiversity and geological conservation interests*, but does not provide opportunities for enhancement for marine receptors, as suggested, which falls short of providing a level of betterment that the Council believes the scheme should provide.

A.7 PEIR Chapter 11: Geology and Soils

Intrusive investigation and monitoring

A.7.1 The chapter states that "an intrusive investigation will be carried out" (Table 11.2). However the scope of that investigation and also the longer-term monitoring of groundwater and land gas conditions is not defined. The risk of this, depending on the duration of the post-investigation monitoring, is that adequate baseline information is not collated, which should be included for obtaining any seasonal, atmospheric or tidal variations to ensure that the risk assessments undertaken thereon consider worst case conditions that the Council and other stakeholders can fully consider.

Minerals Safeguarding Assessment commitments

A.7.2 The chapter states in Table 11.2 that a mineral safeguarding assessment will be prepared and discussions held with the regulatory authorities. This should be undertaken at an early stage, such that any restrictions or requirements that could



impinge on land outside the footprint of the proposed works are known and that any subsequent additional studies, such as transport assessments, noise, dust etc. are taken into consideration. Minerals safeguarded may be required also for other uses including landfill restoration or other construction activities and allowance would need to be made other than for construction of the development.

Preliminary Sources Study Report (PSSR)

A.7.3 Section 11.3 Methodology clearly states that the study is informed by a PSSR. A PSSR has not been provided so it is not possible assess the detail of the chapter as a consequence at this stage. This document will be required as part of subsequent ES together with any additional supporting studies and assessments.

Study area

A.7.4 The chapter states (11.3.3 and 11.4.49) that the preliminary site walkover "focused on areas of potential interest". This is then contradictory with the definition of study area in subsequent section 11.3.4 which suggests that the "field assessment" included "the land within the development boundary plus a 250m buffer." The buffer zone has been taken as being 250m as being a distance over which significant effects can reasonably be thought to have the potential to occur. In the case of areas of potential contamination this should be reviewed in light of the geological and hydrogeological setting and may need to be increased especially where such higher risk features exist just outside the 250m buffer zone.

Hydrogeology and potential for leachate

A.7.5 With regards to hydrogeology, no commentary is provided with respect to potential perched groundwater in made ground, and/or leachate within landfills. Leachate may present a significant risk both during construction and operation should the works result in uncontrolled breaches of any containment or protective layers.

Risk of natural cavity occurrence

A.7.6 No comment is made on the risk of natural cavity occurrence which may be masked by quarrying activities or overlying deposits including made ground/landfill. In addition, it should be recognised that Soluble rocks are present at depth north of the river and as such dissolution features could be present. This should be expanded upon such that the risk of triggering unstable ground in neighbouring ground can be appraised.

Mitigation

A.7.7 Mitigation measures are predicated on the findings of future studies and risk assessments which are yet to be undertaken and ass such no commentary can be provided at this stage. The statement that the effect is not likely to be significant will depend wholly on the findings of those studies and mitigation provided



A.8 PEIR Chapter 12: Materials

Transportation of excavated materials

- A.8.1 There is insufficient detail on the possible use of the river for the movement of materials this should have received more than a superficial reference (Volume 1 paragraphs 2.18.30 and 12.5.8) and contains only passing reference to the supposed absence of feasible jetty or wharf provision.
- A.8.2 At Section12 Table 12.4, it is assumed that aggregate alone would amount to 225 million tonnes by far the largest materials stream. If this material is transported by road (assuming 20t per load) the Project would require 22,500,000 movements.
- A.8.3 The absence of marine logistics for import or export of materials, plant and equipment results in the assumption that all of these will be transported by road with many hundreds of thousands of movements during the lifetime of the project using strategic and local roads. Fundamentally and significantly the prospect of the tunnel drives occurring from the north (paragraph 2.18.7) would result in all tunnel bore excavated material being transported away along the A1089 corridor to the A13 and the tunnel construction material imported along the same corridors.
- A.8.4 There is no recognition of the option to transport material across the river to reuse or disposal sites south of the river, or conversely to import material from suppliers in the south across the river avoiding adding to congestion at the existing crossing and through Thurrock. Using small 1000t barges would reduce the movement to 225,000 barge visits. In this location on the Thames it would be totally viable to increase the size of barges or vessels.

Transportation of other suitable materials, plant and equipment

A.8.5 The analysis does not include the movements of other suitable materials, plant and equipment. The likely supply for the TBM and components would be from Continental Europe (often France or Germany). No evidence is given of exploring opportunities to bring this equipment and components in by sea/river and transhipping locally. The Port of Tilbury seems to have been largely ignored.

Transportation by rail

A.8.6 The use of rail has been dismissed for excavated material but there is no mention about using rail for other materials, plant or equipment, including TBM components. The PEIR does not appear to specify the focus of the rail study or substantiate how the conclusions were drawn. For example, it is not made clear if existing facilities such as the EWS depot to the east of Gravesend reviewed, or if the opportunity to introduce new rail interchange from the Tilbury Loop was considered. The dismissal of the use of rail (either north or south of the river) does nothing to mitigate the impact of transporting everything by road. This continues to assume substantial impacts on the road network in and around Thurrock.

Innovative mitigation of traffic movement effects

A.8.7 The use of highly sustainable and innovative methods of movements should be appraised – seeking the use of clean fuel and hybrid vehicles within the supply chain and on site– potentially within the worksite boundary and minimising the use of diesel



road vehicles and non-road based plant. Aside from the reference to a Construction Traffic Management Plan (CTMP) there appears no evidence that the massive transport impact on Thurrock during the construction period would be mitigated through the use of low polluting vehicles and plant.

A.8.8 The opportunity is missed to use the project to drive up standards in road logistics and modernising plant.

Reuse of materials to reduce need for waste transport

A.8.9 References are made to the waste hierarchy for materials but there is no quantitative evidence of how this approach will minimise resource use. The PEIR does not demonstrate how the reuse within the project of materials has been maximised to minimise the need for off-site haulage and handling. Rather than freely dismissing the possible reuse of materials, significant investment should be made into establishing new practices and innovation to minimise the need for exporting and importing materials. Not maximising reuse through the Project does not minimise the import and export movement of material – leaving Thurrock to suffer the impacts of traffic movements.

Local sourcing of materials

A.8.10 The PEIR makes statements about the aspiration to source materials locally but no reference is made to the criterion on which these decisions will be made, e.g. price, availability, or other factor. Thurrock Council has no surety that local sourcing would be given proper consideration. This should be extended not only to materials but to workers, plant and equipment – helping to protect local workers and businesses and to minimise the environmental effects of these resource streams.

A.9 PEIR Chapter 13: Noise and Vibration

Study Area

- A.9.1 The study area for the construction phase comprises an area up to 300 m from the development boundary. The PEIR goes on to state that the potential for significant impacts at residential receptors beyond 300 m are unlikely with receptors outside of 300 m to be considered where required. The reasoning behind why impacts beyond this distance are unlikely is not explained and should consider the night-time construction activities proposed which based on lower guidance limits could impact further from the site.
- A.9.2 Furthermore, the assessment of impacts from construction should consider other sensitive receptors beyond dwellings and include schools, hospitals etc as has been stated for the operational study area.
- A.9.3 The operational study area within the PEIR focuses on existing routes that are being bypassed or improved. However, it doesn't consider other affected routes (ie roads not being improved but may have change in traffic flows) as required by DMRB. The PEIR states that this would be undertaken in the ES. Therefore, the full extent of impacts cannot be determined based on the PEIR, which limits the ability of Thurrock Council and other stakeholders to fully understand the significance of effects of the proposal.



Baseline Surveys

- A.9.4 Surveys were undertaken in accordance with the CRTN shortened measurement procedure (3 consecutive hours between 10:00 and 17:00). We would highlight that this procedure is suitable for determining noise levels from a consistent traffic source such as a trunk road. It determines the noise levels over a short time period and uses this to predict the noise levels over an 18 hour time interval. However, in some areas the dominant noise source may not be from road traffic alone or traffic flows at quieter sites are likely to be low and the traffic pattern throughout the 18-hour period may be more variable than compared with the noisier sites where traffic flows are likely to be higher. Therefore, to confirm the that the predictive nature of the shortened measurement procedure is robust we would expect to see longer term measurements to be undertaken to confirm the baseline conditions.
- A.9.5 Further surveys would also be required during daytime, evening and night-time periods to gather background/ambient noise levels for the assessment of ventilation plant and construction during different time periods as it is mentioned that some construction may require extended hours or night-time operations. These should form part of the ES.

Operational Road Traffic Methodology

- A.9.6 The assessment of impacts associated with the road traffic scheme is based on criteria outlined in DMRB. However, in line with national policy these should also be assigned specifically to Lowest Observed Adverse Effect Level (LOAEL) and Significant Observed Adverse Effect Level (SOAEL)'s defined in PPG. The methodology is also not specific in determining the significance level at which point the scheme would provide mitigation measures.
- A.9.7 The calculations have been based on modelling software IMMI and incorporate traffic information. However, there is no reference to topography data being applied in the modelling. We would expect this to be included in the modelling.
- A.9.8 Furthermore, it is not stated if the acoustic model has been validated using the survey data compiled. We would expect this to be undertaken. We note this is mentioned later in section 13.5.3 in that it would be undertaken and presented in the ES but would question if this has been undertaken for the PEIR.
- A.9.9 The PEIR reports potential impacts for two scenarios which are in line with the 'simple' assessment from DMRB. It is not clear why the three scenarios as required for the 'detailed' assessment have not been undertaken at this stage.

Construction and Tunnel Ventilation

A.9.10 At this stage, no methodology/criteria/assessment have been outlined for impacts associated with construction plant, ventilation tunnel and methods of transport to be used through either road/river. However, these should form part of the ES.

Existing Conditions

A.9.11 As indicated earlier the baseline surveys would need to be updated to account for different time periods in order to inform construction noise and tunnel ventilation assessments.



- A.9.12 Furthermore, for the following road sections, the PEIR reports that no ambient/baseline sound survey data has been collected:
 - Along existing A13 between Project and M25 at junction 30
 - Along the existing M25 between junction 28 and the Dartford Crossing
 - Along the existing A282 between Dartford Crossing and the M25/A2 junction
- A.9.13 It is expected that these surveys would be undertaken and the results presented in the ES.

Potential Noise Impacts

A.9.14 Acoustic modelling has been undertaken to determine the impacts in the long-term and short term. However, there is no quantitative description of the number of noise sensitive receptors that could be impacted. The PEIR is generic in stating that receptors could be impacted but doesn't provide a number (i.e are these a few isolated receptors or a larger number of receptors). This fails to inform Thurrock Council and other stakeholders of the significance of impacts identified.

Mitigation

- A.9.15 At this stage the PEIR is generic in its mitigation, with options outlined. There are no specifics of where for example barriers could be positioned to attenuate adverse changes in noise levels.
- A.9.16 In the mitigation options, there is no mention of exploring vertical alignment (i.e. keeping a route low within the natural topography to exploit any natural screening and enhancing this by the use of cuttings) or of the potential impact of speed restrictions on reducing noise impacts.

A.10 PEIR Chapter 14: People and Communities

Planning policy and legislative requirements

- A.10.1 The consideration of the NPPF is superficial. Only four paragraphs, relating the overall approach of supporting sustainable development under a plan-led system and agricultural land, are referenced. While it is agreed that the NPPF does not amount to a criterion against which every application should be judged, it remains a material consideration.
- A.10.2 As drafted, the PEIR does not give adequate consideration to the NPPF and the implications for Thurrock. The PEIR does not appear to have regard to the key NPPF paragraph 11 which sets out a presumption in favour of sustainable development. The critical arm of this policy is in relation to decision taking in circumstances 'where there are no relevant development plan policies, or the policies which are most important for determining the application are out-of-date, granting permission unless: i. the application of policies in this Framework that protect areas or assets of particular importance provides a clear reason for refusing the development proposed; or ii. any adverse impacts of doing so would significantly and demonstrably outweigh the benefits, when assessed against the policies in this Framework taken as a whole.' In the case of the Thurrock, the PEIR does not consider the scheme against the policies of the NPPF as a whole, nor has it been demonstrated that the benefits are



not significantly outweighed by adverse impacts, so it cannot be concluded that the scheme represents sustainable development which should be approved.

Existing environmental conditions

A.10.3 The socio-economic data referred to the PEIR is not the most-recently published information. Furthermore, because it relies on the ONS's annual population survey which is based on very small samples and is notoriously volatile as a result, it does not form a reliable baseline against which to assess the impact of the development. It will be critical for the submission to consider the latest available information in the context of how this sits in the historical trends to understand the true scale of impact.

Commercial and private assets

A.10.4 Assets within 500m of the application boundary are identified in the PEIR. However, no rationale is provided to justify the choice of 500m. The impact of the Consultation Scheme proposal may therefore be greater than assessed.

Development land

- A.10.5 The PEIR takes a selective approach to identifying proposals for new employment, residential and leisure development within the local and wider region. While residential development is listed, in fact it gets only two references, under 'other proposed developments of relevance': firstly at Ebbsfleet (14.4.5b) and then secondly under 'the regeneration of Thurrock' (14.4.5g).
- A.10.6 Reference is made to proposals for the creation of 3,000 additional homes and 9,000 jobs; however, it is unclear how this has been derived. While there is a reference to the Local Development Framework, as set out in Section 3, the figures cited do not match those set out in Thurrock's development plan and instead understate the scale of both housing and job growth.

Non-motorised users

- A.10.7 The PEIR provides a number of tables (14.8-14.11) which sets out the footpaths and bridleways affected by the Consultation Scheme. While references are assigned to them, these references are not used in Figure 14.1 so understanding the potential impact of the Consultation Scheme on these links is challenging.
- A.10.8 IN addition, while some routes are noted as not providing 'any key linkages', the criteria used to judge what constitutes a 'key linkage' is not explained. By implication, it suggests that all other routes are deemed to provide 'key linkages'. Under the current classification, there are four key linkages directly affected by the Consultation Scheme and a further three indirectly affected in the Borough. An additional two classified as not key linkages are identified as being indirectly affected.
- A.10.9 Therefore, it is not possible to confirm whether the PEIR's designation of the links is correct. Nor is consideration given to the way in which these paths may be used by future development in the Borough which may revise the role played by these links.

Human health and wellbeing

A.10.10 The PEIR refers to lower life expectancy, higher rates of cardiovascular deaths and worse levels of excess weight in the Borough relative to the England average.



While some of this information is clearly sourced, other elements appear more as anecdotes. Given the severity of the issues, for the impacts of the proposal to be understood, the submission will need to deal with these points more comprehensively.

A.10.11 In relation to the future baseline, reference is made to the South East Local Enterprise Partnership's growth ambitions in the period up to 2020. This document does not form part of the development plan and does not cover the period in which the impact of the scheme will be assessed. The NPPF's standard method for local housing needs, which identified a need for over 1,000 homes per annum in the Borough alone, which will include significantly higher annual population growth than that set out in Table 14.4, is a much more reliable basis upon which to assess future impact.

Potential effects and mitigation measures

- A.10.12 In view of the above concerns, Table 14.15 which sets out effects and mitigation during construction is lacking in the following areas:
 - Development land: the effect of delaying development of both housing and employment land is not identified or any mitigation proposed
 - Local and wider economy: the effect of construction on access to the port and associated freight transport movement is not adequately considered
 - Community severance: for the reasons set out above, in terms of the nature of linkages affected by the scheme, it is not possible to understand whether the potential mitigation proposed will be sufficient.
 - Changes in amenity for local residents: concerns over the negative impacts are set elsewhere in this report, particularly in relation to air quality, noise and landscape.
- A.10.13 In relation to Table 14.16 which summarises the likely effects and mitigation during operation, there are a number of deficiencies:
 - Development land: for the reasons set out in Section 3 of this report, the PEIR understates the scale of impact on development land in Thurrock. Only through amendments to scheme alignment and through additional junctions will these impacts be mitigated.
 - Local economy: Thurrock's economy is underpinned by transport and logistics. However, for the reasons set out in Section 3, because there are no local connections onto the LTC, the project will have no benefit to Thurrock's economy. In fact, it is likely to harm it because the likely impact on housing land supply and the knock-on for local labour force constraints. Again, only mitigation through scheme realignment and additional junctions will overcome this.
 - Changes in amenity for local residents: the effects after mitigation from issues such as noise and visual impact are expected to be negative or neutral. However, there is no evidence provided in the PEIR to demonstrate that the effect would be neutral.



Human health and wellbeing: while impacts such as improved access to employment is identified, this does not recognise that the local level, the Consultation Scheme would not improve access the local jobs for local residents (current and future). In addition, there are concerns over both the potential nature of the effect and potential mitigation that have been identified under the review of Chapters 6 and 13 of the PEIR.

A.11 PEIR Chapter 15: Road Drainage and Water Environment

Legislative requirements

A.11.1 The chapter identifies the principal Acts of relevance when considering the water environment, however it excludes other guidance that should be incorporated into this section, such as The Environmental Permitting Regulations (2016), PINS Advice Notes (i.e. Advice Note 18 regarding the Water Framework Directive) and The Land Drainage Act (1991).

Significance of likely effects

A.11.2 The chapter refers to the DMRB for the methodology used to assess the potential for the Project to change existing conditions, but does not adequately detail the methodology for assessing the significance of likely effects itself. This should be included for clarity.

Whole system water balance approach

A.11.3 The chapter identifies key receptors such as the Thames Estuary and Marshes (Ramsar sites). The overall water balance of such systems is often a complex interaction between, inter alia, surface water, groundwater and artificial controls. However, it is not clear whether a whole system water balance approach will underpin the EIA and, if so, what this will comprise in terms of data collection.

Flood defence infrastructure

A.11.4 Information regarding the nature, configuration and condition of flood defence infrastructure and flood management assets appears limited and a flood defence condition survey is likely to be required in support of the ES.

Surface water quality sampling

A.11.5 Section 15.5 sets out the further surveys and assessments to be undertaken in support of the EIA, including a FRA and WFD Compliance Assessment. Although groundwater quality sampling is identified, it is not clear what is proposed in terms of surface water quality sampling. This fails to assure Thurrock Council and other stakeholders that the analysis will be comprehensive.

Mitigation

A.11.6 Section 15.6 summarises receptors, potential effects and mitigation measures. This touches on measures such as a Code of Construction Practice, which is typically categorised as 'embedded mitigation'. However, the chapter does not include a schedule of embedded mitigation measures.



Cumulative effects

A.11.7 The PEIR does not include sufficient details regarding the methodology for assessing cumulative effects, the Zone of Influence proposed for the 'water' topic, or the inclusion and exclusion threshold criteria to be applied to the 'long list' of other development, et cetera, all of which require consultation with Thurrock Council and other stakeholders. This limits stakeholders' understanding of how the cumulative effects of the proposal will be assessed.

Flood Risk Assessment

A.11.8 The figures presented in Volume 3 show that significant areas of the Development Boundary lie within Flood Zone 3 and interact with watercourses and flood defence/flood management infrastructure. There is therefore the potential for significant flood risk impacts and detailed assessment will be required (i.e. to understand floodplain extents and identify impact mitigation measures). The chapter notes that hydraulic modelling will be undertaken as part of the FRA, but details are not presented and presumably this is the subject of the FRA scoping process referred to in the chapter. It will not be possible to establish whether (i) the nature of flood risk impacts has been adequately assessed and (ii) deliverable impact mitigation measures have been identified until the FRA has been completed.

A.12 PEIR Chapter 14: Climate

UKCP18 Data

A.12.1 The United Kingdom Climate Projections 2018 (UKCP18) have since been released. The scenario used within the assessment will need to be agreed with the LPA as the high emissions scenario at the 50% probability level using UKCP09 is no longer applicable. Recommend regional projections which are only available on emissions scenario RCP8.5, which is most similar to the high emissions scenario in UKCP09.

In-Combination Effects

A.12.2 In accordance with IEMA guidance 'EIA Guide to Climate Change Resilience and Adaptation', the in-combination effects of climate change with the likely significant impacts of the proposed development should be assessed. This should be an assessment within relevant technical chapters of how impacts of the project will alter the future baseline, using the UKCP18 projections, and the ability of receptors to respond to climate change in combination with the impacts of the project. This will be assessed as part of the FRA, however chapters, notably Biodiversity and People and Communities, should also consider this.

Greenhouse Gases Emissions Assessment

A.12.3 It is unclear on the scope of Greenhouse Gases to be assessed. The PEIR outlines a quantitative assessment will be undertaken and therefore should align with PAS 2080:2016 Carbon management in infrastructure and BS EN 15978:2011 Sustainability of construction works, Assessment of environmental performance of buildings, Calculation method, as set out in IEMA guidance.



Significance

A.12.4 The EIA Regulations require that the ES describes the likely significant effects of the proposed development. The PEIR climate change chapter makes no reference to defining the significance of effects. Due to complexities of global weather variables, there is an absence of significance criteria or a defined threshold for determining the significance of climate impacts in guidance documents. For ease in decision making, it should be clear how significance has been determined, highlighting the uncertainties within the assessment.

-0-

APPENDIX B

<u>Lower Thames Crossing (LTC) – Consultation Response</u>

The consultation response from the Council in its capacity as a landowner pursuant to Section 42(1)(d) of the Planning Act 2008, that is being an owner, lessee, tenant or occupier of land.

The Development is classified as a Nationally Significant Infrastructure Project (NSIP), as defined by the Planning Act 2008 and Highways England is required to submit an application for a Development Consent Order (DCO). The consultation and the Council response is part of the DCO process.

Having considered the impact of the Lower Thames Crossing (the Development) on the Council's land titles it is considered that the proposed Development would have significant negative impacts on the grounds of which the Council objects to the Development as currently proposed.

Existing Land Use

The Council has to date received 46 Land Information Questionnaires (LIQ) from Highways England which following the internal review does not include all of the land titles affected by the Development. The internal review highlighted 212 land titles affected by the proposed Development (inclusive of the Part 1 claims).

The affected land titles fall into various categories of general land use. The breakdown is as follows:

- 14 land titles used as agricultural land;
- 75 land titles used as highways land;
- 82 land titles used as residential land;
- 41 land titles used as other land (park, school and woodland).

Further to the above the Development indicates the land needs to be acquired under the following conditions:

- permanent acquisition of land required;
- temporary use of land required;
- rights to land required for diversion of utilities.

In addition to the above, there are Council titles affected under Part 1 of the Land Compensation Act 1973. From correspondence received from HE on the 26th November 2018, the Council understands that properties within 1.5 kilometres from the centreline will be taken under consideration as potentially having a claim. No 'Part 1 red line' was provided and the Council estimates there are potentially189 land titles within this category.

The below table summarises the titles affected in each category. Some titles are counted in multiple categories as they span categories of land to be acquired.

	Agricultural	Highways	Residential	Other
Permanent	3	11	1	1
Acquisition				
Temporary Use	3	4	1	1
Diversion of	2	0	0	0
Utilities				
Part 1	10	61	79	39
Total	18	76	81	41

A full list of land titles is appended to this response and the Council reserves the right to add additional land titles if and when they become known.

Severance

The proposed route crosses predominantly agricultural land, of which several are owned by the Council EX228905, 14134 and EX783057 (not exclusive), which as a direct consequence of the scheme, are permanently lost or severed by land take. In respect of the severed land, there will be a number of fields that, as a result of the scheme, will be rendered unsuitable for farming purposes owing to their size and shape. This will have a significant negative impact on the Council's ability to farm the land in an economically viable way or generate interest from parties seeking to lease agricultural land.

The Council objects to the Development as it will sever the Council's land titles EX228905, 14134 and EX783057 (not exclusive) and adversely impact the Council's ability to use the land titles for agricultural purposes in an economically viable way.

Partial Extinguishment

Agriculture is a marginal business activity and the partial extinguishment of commercial activity during the development period may render some or all of these interests non-viable during this period to the point that temporary disruption will lead to permanent failure.

The Council objects to the Development as partial extinguishment of the agricultural tenancies risks the Council's land becoming idle and would result in loss of income and loss of visual amenity.

Loss of Value and Loss of Residential Amenity

The proposed Development has a negative impact on value owing to environmental impacts on a number of the Council's land titles. The most immediate affected titles will be EX781158, EX862852, EX865408 and EX847209 (not exclusive). The aforementioned land titles are residential properties and the proposed Development

will significantly impact value of the Council's residential stock through reduced rental income and reduction of sale value as a direct consequence of the Development.

The Council is a Housing Authority and under an obligation to provide satisfactory housing to its residents. This standard will be compromised by increased noise, dust, vibration, light pollution, right of light issues (due to embankment) and loss of outlook.

The Council objects to the Development as it will adversely impact the value and amenity of the Council's residential portfolio.

Loss of Residential Property

The proposed Development requires permanent acquisition of the Council's land title EX376390 known as Gammon Field. The site is an occupied gypsy and traveller site with capacity of 21 plots including a plot used for the purposes of warden accommodation.

The Council is under statutory obligation under Housing Act 2004, Part VI of the Housing Act 1996 and the Race Relations (Amendments) Act 2000 to provide sites for accommodation of gypsy and traveller communities. Only three such sites are currently provided in the borough.

Given the existing site will be lost as a result of the proposed Development, there is a clear established need for the relocation of the traveller site. As stated in Policy CSTP3 in the Local Plan Core Strategy, proposals for new or extensions to existing gypsy traveller sites will be considered by reference to the following criteria:

- any proposed new site must be accessible by foot, cycle and/ or public transport to local services and facilities, such as shops, schools, healthcare and other communal facilities:
- the site proposal will also not unacceptably impact upon the safety and amenity of the occupants and neighbouring uses;
- will not cause unacceptable harm to the character and appearance of the area and will not result in an unacceptable visual impact;
- the proposed accommodation on the site will not normally comprise more than 5 individual pitches:
- the site will have safe and convenient access to the road network and would not cause a significant hazard to other road users;
- the site will be supplied with essential services such as water, power, sewerage, drainage and waste disposal;
- the vulnerability of the proposed site to flood risk.

The proposed location for the travellers site has been identified on the basis of proximity to the existing site without any feasibility work being undertaken as to its suitability of the appropriateness of the site. The proposed location will be impacted by construction impacts for a prolonged period and is oversailed by the relocated 400kV National Grid Transmission electricity pylons. The Council objects to the current proposed site and considers that further work must be undertaken to identify

an appropriate alternative site for this community which does not have the same impacts in relation to the proximity to the pylons and the effects of excessive levels of noise, dust, vibration and pollution.

Loss of Commercial Development Potential

The Development is proposing to temporarily or permanently acquire land that the Council may wish to develop, re-develop or enhance value in other ways. The most significantly impacted land title is EX868929 (Coalhouse Fort).

The Council is currently considering opportunities to develop Coalhouse Fort into an events (banqueting) facility and a visitor attraction with educational use. The Council was recently awarded Coastal Revival Funding to assist with the preparation of a business plan and has already undertaken extensive strategic options analysis. Furthermore, the Council has recently undertaken remedial work to the fabric of the Fort in order to protect the structure and open parts to the general public. The proposed Development will impact the Coalhouse Fort.

The fort is a scheduled ancient monument which is included in the Heritage at Risk register and the area adjacent to the fort is an open space recreational area with a green flag status. Rare botanical species, wildlife and birdlife form the ecosystem surrounding the Coalhouse Fort.

A café concession is already in place at the location. A significant and large area of land in this location is to be sterilised for a protracted period of time during construction of the works. This is because a large area of land will be taken up by the construction compound in the East Tilbury area up to the boundary of the Coalhouse Fort site. This will be the main compound for the whole of the works including the tunnel boring operations which will start north of the River Thames and work south. Further the spoil which will be generated as a consequence (1.5 million cubic metres) will be processed in this location as well before being taken elsewhere within the Borough for reuse or spread in the Tilbury marshes area. The Council is concerned that such operations will make visiting this attraction and the café unattractive and therefore the proposed Development could significantly impact the revenue potential, potentially resulting in operations becoming unviable.

The proposed Development is contrary to the Policy CSTP24 of Thurrock Council's adopted Core Strategy committed to preserving or enhancing the historic environment at Tilbury Fort and Coalhouse Fort, of which the former is of 'international significance'.

The Council objects to the Development as it limits the Council's potential to develop, re-develop or enhance the value of the historic / commercial properties and the affected land titles.

Loss of Residential Development Potential

The proposed Development is impacting a number of land titles currently used for agricultural use that have potential to accommodate housing in the near future.

Thurrock's emerging Local Plan is likely to identify the need to deliver significant residential units in the Borough over the coming decades and the Council's land titles may be used to support the Council. Severance of land, increased noise, pollution and vibration are severely limiting or removing residential development potential and will further constrain the delivery of housing in the area.

The Council objects to the Development as it limits the Council's potential to develop the affected agricultural land titles as residential use.

Sterilisation of Land

Major utilities lines will be moved in order to accommodate the Development. The Development proposal is indicating a power line will run over a number of Landowner's land titles. This would, in accordance with best practice, create a wide corridor of land which could not be used for residential development.

Further to the above the diversion of gas and water mains might affect the Council's land titles. The Council has not been provided with any detailed drawings depicting diversion of utilities.

The proposed Development will require a large volume of spoil from tunnelling and cutting to be deposited in the surrounding area. Highways England needs to follow Government's policy on hazardous and non-hazardous waste minimising the impact on human health and the environment. The key requirement of the policy is that the developer employs satisfactory waste management / mitigation to ensure the long-term of future potential uses of the site is retained. A Waste Management Plan was not part of consultation material.

The new land levels created on site to accommodate the Development will have an impact on the future development potential and places 'run-off' obligations on the Landowner, further limiting the land use. Applications for projects in Flood Zones 2 and 3 should be accompanied by a Flood Risk Assessment (FRA). This should identify and assess the risks of all forms of flooding to and from the Development and demonstrate how these flood risks will be managed, taking climate change into account. A FRA was not part of consultation material.

The Council objects to the Development as the proposed re-routing of utilities impact the Council's ability to develop the land, imposes restrictions on the Council's land and reduces the value of the Council's land.

The Council objects to the Development as the Waste Management Plan was not consulted upon.

The Council objects to the Development as the Floor Risk Assessment was not consulted upon.

Ongoing Future Liabilities

The proposed Development will create future ongoing liabilities for the Council, the full extent of which is yet to be quantified. The Council will be impacted by (among other things):

- increased maintenance cost of the land due to fragmentation of land titles;
- subjected to loss of income due to involuntary termination of agricultural or commercial leases as the lessee business is affected by the Development;
- increased estate management cost to mitigate the negative impact of pollution and vibration on the buildings;
- maintenance of flood zones and geotechnical properties of re-graded land or land used for spoil deposits.

Further to the above the Council could suffer structural damage to buildings and structures caused by construction and operational vibration and subsidence. The issue could be amplified by the geotechnical properties of the soil in the area.

The Council objects to the Development as the Development potentially saddles the Council with unquantifiable future liabilities.

Loss of Enjoyment

A number of land titles will be affected during the construction period and acquired on a temporary basis. The Development will remove the Council's rights to use the land, lease the land and subject the Council's tenants to high levels of noise, dust, vibration, increased vehicle emissions and light pollution.

The Council objects to the Development as it will disrupt commercial activity (agricultural leases) and impact the Council's tenants' right to quiet enjoyment.

Injurious Affection

The proposed Development will affect a large number of land tiles that fall under the Part 1 Land Compensation Act 1973. The Council has 189 land titles within 1.5 kilometre distance from the centreline and 79 of these land titles refer to residential properties. These properties will suffer continuous disruption resulting in loss of rental and capital value and increased maintenance cost to mitigate the negative impacts of the Development.

Excessive noise or vibration can have significant impacts to quality of life of resident's and can lead to increased corporate landlord liabilities. The potentially undisclosed health and safety issues could result in added cost to the Council.

As noise impact assessments are yet to be carried out, we object to the Development as it will significantly worsen the living environment in the Council's residential properties, exposing tenants to excessive noise, dust, vibration and pollution.

Loss of Public Amenity

The Development is cutting across or adversely impacting a number of the Council's land title used as public amenity. It is worth reiterating that the proposed Development will take a large amount of agricultural land, across a large area which inherently significantly impacts the wider landscape and countrywide views. Additionally, excessive noise or vibration can have significant impact on common use and enjoyment of areas of value such as parks, quiet places and areas with high landscape quality.

The Development will permanently impact the Scheduled Ancient Monument, part of which is also held under Council's land title EX228905. Development is restricted in accordance with the Local Plan policy PMD4 – Historic Environment.

The Development could impact the Additional Open Space, part of which is also Council land title 14134. Development is restricted in accordance with the Local Plan policy PMD5 - Open Spaces, Outdoor Sports and Recreational Facilities. The Council needs to understand more from Highways England about how such impacts can be mitigated.

The Development could have a negative effect on enjoyment of Existing Open Space, part of which is also Council land title EX865622 and EX862852. Development is restricted in accordance with the Local Plan policy PMD5 - Open Spaces, Outdoor Sports and Recreational Facilities. This is as a result of ongoing construction activities over a protracted period of time due to noise, dust, vibration and other construction activities.

The Council objects to the Development as it worsens the provision of open space in the Borough and impacts the enjoyment of public open spaces.

Procedure to Date

The Government recognises that for major infrastructure projects such as the Lower Thames Crossing, a 'one-size-fits-all' approach is not appropriate due to the varying communities and environments in which they are located. Applicants for DCO's, who are best placed to understand the details of their applicant, should work with the relevant Local Authorities, who have a unique knowledge of their local communities, to develop plans for consultation.

Larger, more complex applications, such as the Development, will usually need to go beyond the statutory minimum timescales laid down in the Planning Act to provide enough time for consultees to understand the proposal and formulate a response.

Highways England begun the consultation process on 10th October 2018 and whilst the consultation period for the Development extends beyond the statutory consultation period of 28 days, consultation was originally due to begin one month prior.

The deadline for response was not extended, and the Council wrote to Highways England to extend this deadline. Highways England refused to do so, which goes against Government advice to work together with Local Authorities in the

consultation process. This is further considered unreasonable by Thurrock Council, as the red-line boundary has been increased by approximately 68% since its original conception. This is a significant change in the scheme proposal which is worthy of further consultation.

Conclusion

The Council objects to the proposed Development for the reasons listed above. However there is an acknowledgment of the requirement to work with Highways England and develop a proposal that mitigates the negative impacts on the Council's land titles and maximises the benefits to the wider community.

Schedule of Council titles affected by the proposal

Preliminary and subject to change.

Title	Title Description
Number	
14134	land on the north side of Treetops School, Buxton Road, Grays; land lying to the east of Millford Road, Grays; land adjoining 1 Grays Corner, Baker Street, Orsett; land on the west side of Heath Road, Orsett and land at Stanford Road, Orsett, Grays
EX110732	being two pieces of land on the east side of Cedar Road and Cherry Walk
EX110985	Land on the north east side of Cherry Walk, Thurrock
EX111130	land lying to the north east of Cherry Walk
EX125799	Land on the East side of Cherry Walk, Grays
EX13360	3 Street Farm, West Road, South Ockendon (RM15 6PL)
EX140328	Land lying to the south of Long Lane, Grays
EX150535	land on south west side of Princess Margaret Road, Thurrock
EX150536	land on the North East side of Princess Margaret Road, East Tilbury
EX151054	land and buildings lying to the east of Tamarisk Road, South Ockendon
EX162853	Land on the south west side of East Tilbury Road, Linford, Stanford-le-Hope
EX168302	8, 9 and 17 Frome, East Tilbury, Tilbury (RM18 8TD)
EX169107	land and buildings to the east and west sides of Coronation Avenue, East Tilbury
EX171057	land and buildings on the North side of Coronation Avenue, East Tilbury
EX175444	land and buildings lying to the North of Coronation Avenue, East Tilbury
EX178543	land and building on the south side of Princess Avenue, East Tilbury, Tilbury
EX184963	land in Peartree Close, South Ockendon
EX192280	land on the north side of West Road, South Ockendon
EX201738	land and buildings on the West side of Heath Road, Chadwell St Mary
EX203180	land on the East side of Brentwood Road, Orsett
EX211727	land on the west side of Brentwood Road, Orsett
EX214429	land lying to the North West of Stanford Road, Grays
EX221445	land on the North Eastern corner of Stanford Road and Rectory Road, Orsett
EX228905	land on the south side of the A13 Orsett
EX231235	land on the West side of Brentwood Road, Thurrock
EX242165	land on the North side of Stanford Road, Grays
EX242936	land lying to the north east of East Tilbury Road, Linford, Stanford-le-Hope
EX243773	land on the north east side of Coronation Avenue, East Tilbury, Tilbury
EX244864	16 Fanshawe Road, Chadwell St Mary, Grays, (RM16 4XA)
EX25346	The Aveley Estate, South Ockendon
EX26234	land on the south side of Station Road, South Ockendon and land lying to the east of Mill Road, South Ockendon
EX266864	land on the West side of East Tilbury Road, Muckingford
EX275011	Thomas Bata Memorial Park and Social Centre, East Tilbury
EX282745	85 Coronation Avenue, East Tilbury, Tilbury (RM18 8SW)
EX290120	Land on the North side of Stanford Road, Orsett
EX307803	Land lying to the West of Peartree Close, South Ockendon
EX322502	land on the South East side of Stenning Avenue, Linford
EX326960	13 Morant Road, Chadwell St Mary

Title	Title Description
Number EX341189	land on the North West side of Hoford Road, Mucking
EX341169 EX351224	land on the south west side of Princess Margaret Road, Linford, Stanford-le-Hope
EX362761	1-33, Benyon Court, Peartree Close, South Ockendon (RM15 6PY)
EX362761 EX36811	land on the east side of Princess Margaret Road, East Tilbury, Tilbury
	- · · · · ·
EX376385 EX376390	land on the South Western side of Rectory Road, Orsett, Grays
	land lying to the North West side of Long Lane, Orsett
EX385791	Land at A13, Orsett, Grays
EX404376	Land on the North East side of Princess Margaret Road, Linford
EX405658	Land on the South West side of Princess Margaret Road, East Tilbury
EX411845	Land on the South West side of Princess Margaret Road, Linford, Stanford-Le-Hope
EX416497	Land on the south west side of Princess Margaret Road, Linford, Stanford-le-Hope
EX422585	land on the East side of Princess Margaret Road, Linford, Stanford-le-Hope
EX42582	land lying to the south of Stifford Long Lane
EX436720	land on the east side of Princess Margaret Road, East Tilbury
EX439160	land on the south west side of Princess Margaret Road, East Tilbury
EX450075	two parcels of land on the South West side of Princess Margaret Road, Linford
EX450706	land on the south west side of Princess Margaret Road, East Tilbury
EX467290	land on the west side of Princess Margaret Road, Linford
EX468948	The Prince Of Wales, West Road, South Ockendon (RM15 6PA)
EX479501	Fire Station, Stanford Road, Orsett, Grays (RM16 3DU)
EX480893	two parcels of land lying to the South of Trent and the South West of Frome, East Tilbury
EX486925	land lying to the North East of East Tilbury Road, Linford Wood
EX491637	land on the South East side of Stanford Road, Grays
EX496887	Land adjoining Alandale, Princess Margaret Road, Linford, Stanford-Le-Hope (SS17 0QY)
EX50907	land lying to the east of St Nicholas's Church, South Ockendon
EX510124	land on the South side of Muckingford Road, Linford
EX546092	Land on the north side of Muckingford Road, Linford
EX547931	Land at Fen Lane, Bulphan
EX552552	land lying to the south of Felicia Way, Chadwell St Mary
EX55650	Benyan C P School, Tyssen Place, South ockendon (RM15 6PG)
EX559806	land on the south-east side of Sycamore Way, South Ockendon
EX56636	the site of a proposed road between West Road and Avontar Road, South Ockendon
EX583112	The Brandon Grove Community Club, Brandon Groves Avenue, South Ockendon (RM15 6SB)
EX593956	Garage 711a Quince Tree Close, South Ockendon
EX59743	land on the South side of West Road, South Ockendon
EX601546	Land on the west side of Princess Margaret Road, East Tilbury
EX604253	land comprising open areas, Brandon Groves, South Ockendon
EX63741	land in Stanford Road, Thurrock
EX638479	Land on the east side of Princess Margaret Road, East Tilbury
EX645124	Land off Holly Drive, South Ockendon
EX666437	Six pieces of land on the west and east sides of Cole Avenue, Chadwell St Mary
EX669550	Land on east side of Margaret Road, East Tilbury
EX678236	four pieces of land lying to the north of Mollands Avenue, South Ockendon

Title	Title Description
Number EX679117	land lying to the north east of East Tilbury Road, Linford, Stanford-le-Hope
EX707721	Garage 541 Larkspur Close, South Ockendon
EX746111	Site of Torells County Secondary School For Girls, Buxton Road, Grays (RM16 2XW)
EX780708	Land lying to the south west of Station Road, East Tilbury
EX781075	Land on the north side of Stifford Clays Road, Orsett, Grays
EX781128	Land on the east side of North Road, South Ockendon
EX781158	land on the south side of Stifford Clays Road, Orsett
EX781165	Land on the east side of Rowley Road, Orsett, Grays
EX781251	Land lying to the south of Waltons Hall Road, Stanford-Le-Hope
EX781950	land and buildings at Baker Street, Orsett
EX783057	Land lying to the north of Muckingford Road, Tilbury
EX783058	Land lying to the east of Cole Avenue, Chadwell St Mary, Grays
EX783068	Land lying to the east of Baker Street, Orsett, Grays
EX786813	Land lying to the south of School Lane, Orsett, Grays
EX787135	Land lying to the east of South Road, South Ockendon
EX787206	Land and buildings lying lo the east of South Road, South Ockendon
EX793929	Garage plot 30, Vigerons Way, Chadwell St Mary
EX813149	Garage, 752 Celadine Close, South Ockendon
EX842876	Land on the east side of Ruskin Road, Grays
EX842941	Land on the north side of River View, Grays
EX842988	Land on the west side of Ruskin Road, Grays
EX843184	Land at Ruskin Road, Grays
EX843284	Land on the west side of Ruskin Road, Grays
EX847041	Land on the north-west side of Morant Road, Grays
EX847209	Land on the south-east side of Morant Road, Grays
EX847280	Land lying to the north of St Michaels Road, Grays
EX854954	Land at Stanford Road, Grays
EX855834	Land and buildings at Haven Place, Grays
EX857218	Land at Lime Close, South Ockendon
EX857298	Land on the north side of River View, Grays
EX857719	land at Pound Lane, Orsett
EX857811	Land on the south side of Long Lane, Grays
EX858022	land lying to the north of Linford Road, Grays
EX858045	Land on the north side of Long Lane, Grays
EX858201	Land on the east side of Blackshots Lane, Grays
EX858274	Land on the east side of Kerry Road, Grays
EX858351	Land on the west side of Jesmond Road, Grays
EX858388	Land at Springfield Road, Grays
EX858509	Land on the south side of Highfield Gardens, Grays
EX858549	Land on the south side of Laird Avenue, Grays
EX858592	3 St. Cedds Cottages, Princess Margaret Road, East Tilbury, Tilbury (RM18 8PL)
EX858628	Land on the south west side of Heath Road, Orsett, Grays
EX858743	Land on the east side of Brentwood Road, Grays

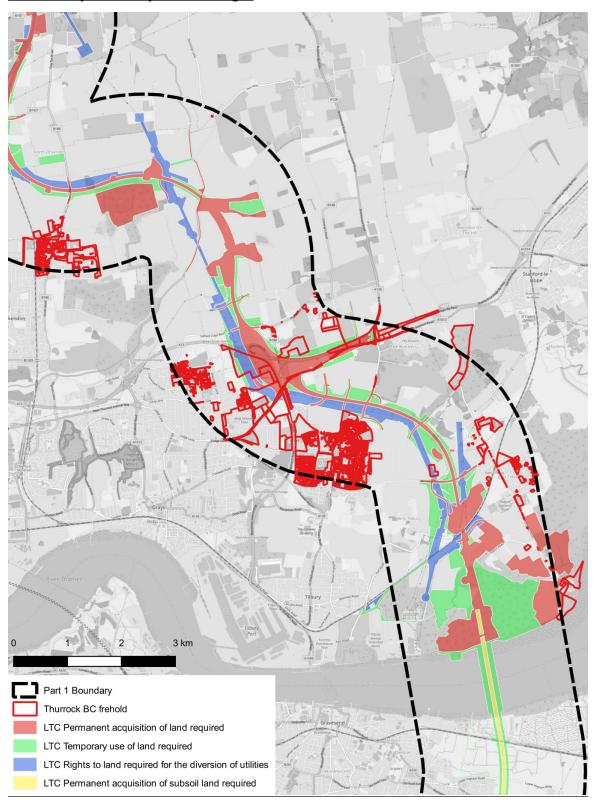
Title	Title Description
Number	
EX858960	Land at Farrow Gardens, Grays
EX859085	Land on the north side of Prince Philip Avenue, Grays
EX859384	Stifford Clays Primary School, Whitmore Avenue, Grays (RM16 2JA)
EX859411	Land at Whitmore Avenue, Grays
EX859439	Land at Prince Philip Avenue, Grays
EX859480	Land at Prince Philip Avenue, Grays
EX859518	Land at Whitmore Avenue, Grays
EX859768	Land on the west side of Brentwood Road, Grays
EX860210	Land at Blackshots Lane, Grays
EX860255	Land at Oakway, Blackthorn Road, Meadow Road and Fairway, Grays
EX860262	Land west side of Orsett Heath Crescent, Grays
EX861090	Land on the north side of Brentwood Road, Orsett, Grays
EX861132	Land at Brentwood Road, Orsett, Grays
EX861178	Land at Stanford Road, Grays
EX861213	Land at Stanford Road, Grays
EX861222	Land at Stanford Road, Grays
EX861229	Land at Stanford Road, Grays
EX861277	Land at Stanford Road, Grays
EX861359	Land at Stanford Road, Grays
EX861561	Land at Leasway, Grays
EX861621	Land at Leasway, Grays
EX861635	Land at Oakway, Grays
EX861747	12 Grangewood Avenue, Grays (RM16 2GH)
EX861896	Land on the west side of Brentwood Road, Grays
EX861916	Land at Oxford Avenue and Merton Place, Grays
EX862084	Land at The Firs, Grays
EX862096	Land at Leasway, Grays
EX862107	Land at Elmway, Grays
EX862258	Land at Princess Margaret Road, East Tilbury, Tilbury
EX862295	Land at Brentwood Road, Grays
EX862332	Land at Princess Margaret Road, East Tilbury, Tilbury
EX862353	land at Somerset Road and Lower Crescent, Linford, Stanford-le-Hope
EX862689	Land lying to the west of Princess Margaret Road, Linford, Stanford-Le-Hope
EX862720	Land on the west side of North Road, South Ockendon
EX862779	Land lying to the west of Princess Margaret Road, East Tilbury, Tilbury
EX862824	land at Waterson Road, Claudian Way, Malpas Road & St Patricks Place, Grays
EX862852	Land on the north west side of Brentwood Road, Grays
EX863138	Land on the east side of Grangewood Avenue, Grays
EX863155	Linford Village Hall, Lower Crescent, Linford, Stanford-Le-Hope (SS17 0QP)
EX863521	Land at Whitmore Avenue, Grays
EX864016	Land at North Road, South Ockendon
EX864159	Land on the south side of West Road, South Ockendon
EX864281	Land on the west side of South Road, South Ockendon
	✓ ***** ******************************

Title	Title Description
Number EX864421	Land on the west side of South Road, South Ockendon
EX864677	Land at Tamarisk Road, South Ockendon
EX864709	Land at South Road, South Ockendon
EX864744	Land on the north side of West Road, South Ockendon (RM15 6PH)
EX865055	Land at South Road, South Ockendon
EX865087	Land at South Road, South Ockendon
EX865298	Land at West Road, South Ockendon
EX865408	Land at Courtney Road, Grays
EX865622	Land lying to the south of Wickham Road, Grays
EX865661	land at St Francis Way, Grays
EX865683	Land at St Francis Way, Grays
EX865794	Land at Waterson Road, Grays
EX865829	Land at Waterson Road, Grays
EX866008	Land at Brentwood Road, Orsett, Grays
EX866244	Land on the west side of Muckingford Road, Linford, Stanford-le-Hope
EX866537	Land lying to the south west of East Tilbury Road, Linford, Stanford-Le-Hope
EX866663	Land at Stifford Clays Road, Grays
EX866706	Land on the west side of Heath Road, Grays
EX867004	Land at Heath Road, Orsett, Grays
EX867194	land on the northwest of Muckingford Road, Linford, Stanford-Le-Hope
EX867330	land at Pound Lane, Orsett, Grays
EX867331	Land at High Road, Orsett, Grays
EX867937	Land on the south side of Muckingford Road, Linford, Stanford-le-Hope
EX868027	land on the west side of Muckingford Road, Linford, Stanford-le-Hope
EX868507	Land on the west side of Brentwood Road, Grays
EX868929	Coalhouse Fort, Princess Margaret Road, East Tilbury (RM18 8PB)
EX869003	Land at Princess Margaret Road, East Tilbury, Tilbury
EX869177	Land at Heath Road, Orsett, Grays
EX869192	Land on the west side of Mill Lane, Orsett, Grays
EX869529	Land on the west side of North Road, South Ockendon
EX869808	Land on the north side of North Road, South Ockendon
EX869874	Land on the north side of Heath Road, Orsett, Grays
EX872669	Deneholm County Primary School, Culford Road, Grays (RM16 2SS)
EX875922	Land lying to the south of Claudian Way, Grays
EX882359	Woodside Cp School, Grangewood Avenue, Grays (RM16 2GJ)
EX884665	land lying to the north of Riverview, Chadwell St Mary, Grays (RM16 4DH)
EX884677	Land at Stanford Road, Orsett, Grays
EX884682	Land at Stanford Road, Orsett, Grays
EX884740	Land at Stanford Road, Orsett, Grays
EX921554	Land on the south side of Wingfield Drive and land on the west side of Cassell Close, Orsett, Grays
EX936070	Land on the north side of Long Lane, Grays
EX936260	land on the west side of Buckingham Hill Road, Stanford-Le-Hope
EX940089	garage 147 Gooderham House, Godman Road, Chadwell St Mary, Grays

Title Number	Title Description
EX944756	Blackshots Library, Blackshots Lane, Grays (RM16 2JU)
EX99265	land lying to the north east side of Cherry Walk, Thurrock

Plan
Thurrock Borough Council land titles affected by the proposed Lower Thames
Crossing –map.

Preliminary and subject to change.





Thurrock Lower Thames Crossing Task Force - Summary of Key Priorities

While Thurrock Council remains opposed to the proposed Lower Thames Crossing (LTC) being developed by Highways England in the Borough, as part of the response to the Preferred Route Announcement, Thurrock Council established a cross party 'Lower Thames Crossing Task Force' which included representation of local residents, the business community and the local action group opposing the scheme.

The following list captures some of the most frequently raised concerns, issues and priorities associated with the project to date. Thurrock Council and the Task Force remain opposed to the Highway England development of a crossing in this location. However the list below is intended to illustrate the real cost of the LTC on Thurrock and its communities and if Highways England take these seriously and factor the cost of remedy it will fundamentally affect the Business Case for the scheme. This can be read in conjunction with the Thurrock <u>response</u> to PINS.

It is without prejudice and those attending the Task Force will keep this list under review as and when HE provides additional information.

Qu	Mitigation Schedule	Topic	Question	Response	Actions
Number	Reference				
1a(i)	3, 9, 46, 47, 48, 49,	Business Case	How much of this scheme is time	To be answered as part of the	
	50, 52, 53, 54,		savings for trips already on the road	transport modelling work	
			network		
1a(ii)	3, 9, 46, 47, 48, 49,	Business Case	Real jobs and growth: how much	Request information from HE	
	50, 52, 53, 54,		will be in Thurrock		
1a(iii)	3, 9, 46, 47, 48, 49,	Business Case	How much of this scheme is simply	To be considered by the Council as	
	50, 52, 53, 54,		creating more journeys by car and	part of the transport modelling work	
			longer trips	to inform the Council's consultation	
				response	
1a(iv)	3, 9, 46, 47, 48, 49,	Business Case	If jobs are the highest priority (not a	Request information from HE	
	50, 52, 53, 54,		few minutes shaved off m25		
			journey times) how would this		
			scheme compare to say a crossing		
			at Canvey		
1b	3, 9, 46, 47, 48, 49,	Business Case	Who is to fund the entirety of the	The Chancellor announced in his	

	50, 52, 53, 54,		scheme	budget on 29.10.18 that no further PF2 contracts will be signed by the Government. LTC was expected to	
				comprise of a mix of Design and	
				Build (DB) and Design, Build, Finance, Maintain (DBFM) contracts.	
				Since the announcement has been	
				made there is no clarity around the	
				funding for LTC other than there will	
				be a requirement for funds to come	
				from the Roads Investment Strategy	
				(RIS) 2 and RIS3 programmes which	
1c(i)	3, 9, 46, 47, 48, 49,	Tilbury Docks Link	Is this confirmed as part of the core	run from (2021 and beyond) This does not form part of the	
10(1)	50, 52, 53, 54,	Road	scheme	consultation scheme and is not part	
	30, 32, 33, 34,	Nodu	Scheme	of the DfT Client Scheme	
				Requirements.	
1c(ii)	3, 9, 46, 47, 48, 49,	Tilbury Docks Link	HE must design for genuine	This is no longer part of the scheme	
	50, 52, 53, 54,	Road	consultation a dual carriageway		
1c(iii)	3, 9, 46, 47, 48, 49,	Tilbury Docks Link	There are notable views as to the	This is no longer part of the scheme	
	50, 52, 53, 54,	Road	relative merits of downgrading the		
			A1089. What are HE proposals and		
1d	3, 9, 46, 47, 48, 49,	Contracts	how will HE manage this sensitivity When can local contractors access	Should also request an indicative	
l I G	50, 52, 53, 54,	Contracts	all current and future HE contracts	programme for the procurement	
				process for the scheme. Market	
				engagement day was held in April	
				this year with A303 Stonehenge	
				scheme which has just been	
				submitted to the Planning	
				Inspectorate for consent.	
				HE Response:	
				local labour, suppliers and	

				contractors are essential to delivering this project, should the scheme be approved and subsequently constructed. The Procurement Strategy, currently being drafted, will include the relevant commitments and our approach to early market engagement. The procurement process timetable is currently under review.	
2a	2, 4, 10,	Involvement of Thurrock Council	HE to commence full and detailed technical assessment with Thurrock Officers and how each and every scheme aspect is genuinely captured by HE and local harm fully mitigated and costed in their current understanding of their proposal.	Technical meetings take place each week to discuss scheme development with officers and share information. The work to identify and mitigate harm will be ongoing throughout the process including consultation, examination, decision and delivery	
2b(i)	2, 4, 10,	Involvement of Thurrock Council	HE must accept that this scheme must be scrutinised in exactly the same manner as other NSIP's such as Purfleet, Tilbury 2 etc. albeit the sheer scale, impact and potential lack of benefit to Thurrock makes this all the more concerning.	The Planning Inspectorate will appoint an independent panel of inspectors to assess the application. The examination process will thoroughly and objectively test the application and evidence before a report is given to the SoS for Transport on which to make a determination	
2b(ii)	2, 4, 10,	Involvement of Thurrock Council	As developer, understand the full and significant impacts on Officer resources and democratic time and our ability to respond in advancing	A PPA is being negotiated to assist with providing resources	

			any Application of a DCO.		
3a	20, 21	Alternatives to this proposal	The Planning Inspectorate has demanded that these be set out – when will HE share with Thurrock how they intend to respond	Alternatives that have been considered are included within the preliminary environmental information. Further assessment of the alternatives will be provided with the DCO application and should conform with the National Policy Statement for National Networks	
3b	20, 21	Alternatives to this proposal	All the historic crossing capacity (1963, 1980, 1991). This crossing will last 120 years at least. Will there ever be anything other than more roads when there is a need to safeguard and future proof for alternative modes	To be considered as part of the transport assessment work	
4a	9,	What is the scheme and how will the network operate?	When will we know the precise capacity of the crossing? This has already become 3 lanes through the tunnel, then up to the A13 but no detail thereafter.	The scheme is now three lanes throughout. This will be answered as part of the Council's analysis of the consultation material	
4b	9	What is the scheme and how will the network operate?	What is the capacity of the Tilbury Docks Link road and will the proposed design work?	This no longer forms part of the scheme	
4c	9	What is the scheme and how will the network	M25 / A2 Junction will be diversion point for the LTC; then back on to the M25. Can you	To be considered by the Council as part of the transport modelling work to inform the Council's	

		operate?	prove that the entire network will be able to cope and that LTC does not simply create a new connection but with roads and junction either side at gridlock?	consultation response	
5a	2, 5, 12, 13, 14, 23, 24, 27, 30, 31, 32, 33, 34, 38,	Design of the new Crossing	HE to provide detail of when and where Thurrock can genuinely influence HE proposals. HE must demonstrate where we can or cannot influence the scheme. The DCO process demands genuine consultation rather than keep telling us what you have decided.	HE response: we are open and listening to comments on the entirety of the proposals within our Statutory Consultation, as nothing is committed at this stage.	
5b	2, 5, 12, 13, 14, 23, 24, 27, 30, 31, 32, 33, 34, 38,	Design of the new Crossing	The tunnel portal as currently described is within the SSSI. HE must undertake full assessment (now) to adequately consider and respond to demands that it stay in tunnel until North of the railway line (a key concern of the taskforce).	Current proposal to be considered by the Council as part of the consultation response. Need to review the Preliminary Environmental Report (PEIR)	
5c	2, 5, 12, 13, 14, 23, 24, 27, 30, 31, 32, 33, 34, 38,	Design of the new Crossing	HE must provide alternative options for tunnelling and cut and cover at all junctions and sensitive areas. These worked up options to be discussed in detail	To be considered as part of the Council consultation response.	

5d	2, 5, 12, 13, 14, 23, 24, 27, 30, 31, 32, 33, 34, 38,	Design of the new Crossing	with Thurrock Council prior to the Application for the DCO. All slips to have detailed designs developed for cut and cover as now being developed north of Thurrock on the M25. These designs to be open for genuine consultation and consideration by Thurrock Council.	Not currently part of the proposal. Need to assess the junction with A13/A1089 but unlikely there is room in this location for the design suggested	
5e	2, 5, 12, 13, 14, 23, 24, 27, 30, 31, 32, 33, 34, 38,	Design of the new Crossing	The legacy impact of road elevations – especially over the MarDyke valley needs to be fully recognised and addressed. A detailed understanding of the potential for cut and cover instead of highly elevated structures is needed including areas such as Chadwell St Mary, Orsett, Baker Street, Stifford Clays / Blackshots, Ockendon, Bulphan.	Thurrock to be involved in discussions/detail around design. To be discussed with HE at technical meeting	
5f	2, 5, 12, 13, 14, 23, 24, 27, 30, 31, 32, 33, 34, 38,	Design of the new Crossing	More detail is needed beyond the current red line boundary and we need to have guarantees that HE is designing in robust mitigation including significant planting (510	To be considered as part of the PEIR and the development of the ES	

			metres) either side of the road (for masking the road, wild life protection, and creation of new community links for cycling, walking and equestrians).		
5g	2, 5, 12, 13, 14, 23, 24, 27, 30, 31, 32, 33, 34, 38,	Design of the new Crossing	Where is HE's construction plan in terms of access routes / haul routes to enable construction to commence.	There is some information in the consultation material but this is to be subject of HE technical meeting and fed back as part of ongoing scheme design. Ultimately the routes agreed will be secured in a requirement which can be enforced by the Council	
6a	19	Incident Management	Action is needed now on current gridlock – can HE lobby DfT for strategic action reflecting the local observations that the actual need is for better management of the current crossing rather than any suggestion of a new crossing.	The NPS identifies the need for another crossing of the Thames. The [insert name of group] of which Thurrock is a member meets to discuss this. There is also the Congestion Task Force which meets to discuss existing use of the crossing and its impacts	
6b	19	Incident Management	A new state of the art traffic control centre is need now. Why is it worth spending £6bn for a new crossing but not £60m for	Response from HE: there are references to a regional control centre to oversee traffic within our Guide To Consultation	

U
മ
Q
Œ
_
4
4

			state of the art integrated traffic control 24/7 covering the current crossing and local roads either side. Robust network management is now needed as any crossing is a decade away and once in place would secure additional capacity that supposedly is only possible with a £6Bn LTC. The incident management, delay in response and absence of smart management (including alerts, roadside information, recovery) is not as good as elsewhere in the country (i.e. as now being developed in the West Midlands).	(Pp 130-132). There is a need to consider this further within HE's wider business and no further information is possible at this stage. We would welcome any feedback on this matter within your consultation response.	
6c	19	Incident Management	Full Borough wide traffic microsimulation is needed to understand the knock on effect of incidents on either network. Any new crossing is a decade away – so requires action now, especially with planned housing growth.	To be considered by the Council as part of the consultation response and the outcome from the assessment of the traffic modelling.	

6d	19	Incident Management	As HE have now confirmed that tankers will have unescorted use of any new crossing, can they confirm they will ban / restrict tankers using the current tunnels and thereby remove the delays currently seen?	Response from HE: if this is a requirement of Thurrock Council, then please include it within your response to Statutory Consultation, so it can be properly considered.	
7a	5, 6,7,8,11,15,16,17,18, 25, 27, 28,29, 35, 36, 37, 39, 40-45, 49, 50,	Environmental, Ecological and Health Impacts	The severance of the new road – visual and communities will create separation and segregation especially in historic settings such as Coal House Fort.	To be assessed by the Council and included in the consultation response	
7b	5, 6,7,8,11,15,16,17,18, 25, 27, 28,29, 35, 36, 37, 39, 40-45, 49, 50,	Environmental, Ecological and Health Impacts	Construction impacts of noise, dust and road traffic need to be fully mitigated especially given the prevailing SW wind.	To be assessed by the Council and included in the consultation response. Work will be ongoing on this and will be developed fully in the Environmental Statement. The application will include a Construction and Environmental Masterplan (CEMP) which will be	

7c	5, 6,7,8,11,15,16,17,18, 25, 27, 28,29, 35, 36, 37, 39, 40-45, 49, 50,	Environmental, Ecological and Health Impacts	The visual intrusion demands a maximum tunnelling and the remainder fully screened.	secured by requirements meaning the Council can enforce it To be considered by the Council as part of the consultation response	
7d	5, 6,7,8,11,15,16,17,18, 25, 27, 28,29, 35, 36, 37, 39, 40-45, 49, 50,	Environmental, Ecological and Health Impacts	More road trips will result in greater pollution than would otherwise be the case and an air quality assessment must be undertaken.	This will form part of the ES. There is some information in the PEIR which will be considered as part of the Council's consultation response	
7e	5, 6,7,8,11,15,16,17,18, 25, 27, 28,29, 35, 36, 37, 39, 40-45, 49, 50,	Environmental, Ecological and Health Impacts	A Full Health Impact Assessment must be produced by HE to consider the full health impact of the proposed route on local populations.	This has been agreed and work is ongoing. The Council is coordinating the other LA DPH's and representatives to identify commonality of approach and consistency	
7f	5, 6,7,8,11,15,16,17,18, 25, 27, 28,29, 35, 36, 37, 39, 40-45, 49, 50,	Environmental, Ecological and Health Impacts	Pollution models for noise, air, light and vibration must be set out for the community.	There is some information in the PEIR and further details will be developed as part of the ES production.	

7g	5, 6,7,8,11,15,16,17,18, 25, 27, 28,29, 35, 36, 37, 39, 40-45, 49, 50,	Environmental, Ecological and Health Impacts	How much of the Greenbelt will be lost to this scheme and how might HE mitigate the risk of making the Borough being less attractive to house builders.	Approximately 7%. To be discussed at HE technical meetings	
7h	5, 6,7,8,11,15,16,17,18, 25, 27, 28,29, 35, 36, 37, 39, 40-45, 49, 50,	Environmental, Ecological and Health Impacts	Each and every community, and heritage asset Including Coal House Fort, Tilbury Fort and East Tilbury Village will be irreplaceably damaged – where has HE experienced and mitigated this across its many years of experience.	Response from HE: the effects on such assets will be considered fully within the Environmental Statement and is partially considered within the PEIR, submitted as part of the Statutory Consultation documents. Furthermore, there are various considerations relating to impacts that HE will be subject to within the National Policy Statement for National Networks (NPSNN), particularly in Sections 5.120 – 5.142 on the historic environment.	

New Questions:

Mitigation Schedule	Topic	Question	Response	Actions
Mitigation Schedule Reference N/A	Topic Benefits	Question What's in the scheme for 'us'? ie residents and businesses	Response from HE: As you are aware, the broader benefits are set out within the statutory consultation material. However, in order to summarise, we believe these broader benefits will flow from the seven Highways England objectives for the project (three of which are less relevant for this discussion) and our subsequent technical discussions can be guided accordingly: • To support sustainable local development and regional economic growth in the medium to long term • LTC will support this by strengthening and connecting local communities and improving access to jobs, housing, leisure and retail facilities on both sides of the river.	Actions
			Thames east of London severs local labour and product markets, impacting economies in the surrounding	
	Reference	Reference	Reference What's in the scheme for 'us'? ie	Reference N/A Benefits What's in the scheme for 'us'? ie residents and businesses Response from HE: As you are aware, the broader benefits are set out within the statutory consultation material. However, in order to summarise, we believe these broader benefits will flow from the seven Highways England objectives for the project (three of which are less relevant for this discussion) and our subsequent technical discussions can be guided accordingly: • To support sustainable local development and regional economic growth in the medium to long term • LTC will support this by strengthening and connecting local communities and improving access to jobs, housing, leisure and retail facilities on both sides of the river. • Poor connectivity across the Thames east of London severs local labour and product markets, impacting

				across the river mean more	
				job opportunities for those	
				living in the region, and a	
				greater pool of potential	
				employees. They also boost	
				the market for local	
				businesses	
			0	New training and job	
			O	opportunities created during	
				construction will boost both	
				the local and regional	
				economies	
			_	To be affordable to	
			•		
			_	government and users	
			•	To achieve value for money	
ັ້			•	To minimise adverse	
2				impacts on health and the	
				environment	
_			0	Throughout the design	
)				process we will look to	
				improve and enhance these	
				routes (footpaths,	
				bridleways and cycle paths)	
				as we consider how they will	
				be affected	
			0	We will work in partnership	
				with local authorities and	
				community interest groups	
				to explore how we can	
				improve accessibility and	
				local connections	
			0	Structures along the route	
				will be designed to blend in	

Page 150		

with local surroundings as sympathetically as possible. A number of green bridges are being considered with features such as timber barriers and bollards, gravel, coppice woodland, ground cover planting and shrubs. We will also keep the road as low as possible within the landscape and use natural screening

- o By creating habitats for wildlife, protected species such as otters, water voles and bats, establishing new woodlands and ensuring landscapes are sensitively designed we aim to protect and enhance this rich landscape
- To relieve the congested
 Dartford Crossing and
 approach roads, and
 improve their performance
 by providing free-flowing,
 north-south capacity
- LTC will reduce the number of vehicles using the crossing by 22 per cent with 13 million fewer vehicles using the crossing at opening, vastly improving

	journey times and reliability		
•	To improve resilience of the		
	Thames crossings and the		
	major road network		
0	improve journey times along		
	parts of the A127 and M20		
0	cut congestion on approach		
	roads to the Dartford		
	Crossing (including parts of		
	the M25, A13 and A2)		
0	increase capacity across the		
	Thames from four lanes in		
	each direction currently (at		
	Dartford) to seven lanes		
	each way (Dartford plus the		
	Lower Thames Crossing)		
0	allow nearly double the		
	amount of traffic to cross		
	the Thames		
•	To improve safety		
Clearly	, without the project and		
-	nce to these objectives, then		
conges	tion on the Dartford Crossing		
will inc	rease, the A13 and its M25		
junction will come under further			
pressure, the ports and logistics			
busines	sses will be constrained and		
possibl	y marginalised, due to		
increas	ed congestion on major		
roads F	IGVs will increasingly use		

local roads and local traffic will

increase.

Besides these clear significant broader benefits that residents and businesses can benefit from, we have agreed to continuing our regular technical discussions, particularly we have agreed that we will host a workshop with Thurrock at Beaufort House in order to identify how the Lower Thames Crossing can help to support your Local Plan and explore what synergies there are in terms of benefits. If you could let me know what day you would prefer that meeting to take place (I suggest we do this outside of our normal Wednesday meetings, so that we do not disrupt that schedule) and your proposed agenda, objectives and outcomes, we will go ahead with setting the meeting up.

In addition to the Local Plan workshop, we will continue to work with you over the coming months regarding detailed consideration of NMU connectivity, environmental mitigation areas (for flood compensation and environmental mitigation), tree planting and other environmental enhancements and major utility diversion routes. Such

J
\boldsymbol{a}
Q
$\boldsymbol{\Phi}$
_
\mathcal{O}
ယ

				discussions can then feed into the ongoing design development work and your Local Plan development, as well as providing long term legacy and benefits.
9	N/A	Future-Proofing	Why are lessons not being learned from the A13 East Facing Slips which could result in a similar issue with the lack of access to LTC travelling from the M25 eastbound along the A13	Response from HE: the current scheme has been designed to balance connectivity and local road traffic increases. Please provide your feedback in your consultation response, providing your preferred arrangement and reasons why, where possible.

This page is intentionally left blank

Lower Thames Crossing Task Force Work Programme 2018/2019

Dates of Meetings: 18th June 2018, 16th July 2018, 20th August 2018, 17th September 2018, 15th October 2018, 12th November 2018, 10th December 2018, 14th January 2019, 11th February 2019, 11th March 2019, 29th April 2019

Topic	Lead Officer	Requested by Officer/Member		
18 June 2018				
Cabinet Update	Steve Cox	Members		
Highways England Update	Highways England Update	Officers		
Work Programme	Democratic Services	Officers		
16 July 2018				
Highways England Update	Highways England Update	Officers		
Work Programme	Democratic Services	Officers		
20 August 2018				
Highways England Update	Highways England Update	Officers		
Work Programme	Democratic Services	Officers		
17 September 2018				
Cabinet Update	Steve Cox	Members		
Highways England Update	Highways England Update	Officers		
Work Programme	Democratic Services	Officers		

15 October 2018				
Highways England Update	Highways England Update	Officers		
LTC Questions	Anna Eastgate	Members		
Deep Dive A13 (A1089)/ East Bound Slip Roads	Anna Eastgate	Members		
Consultation Explanation	Anna Eastgate	Members		
Mitigation Schedule	Anna Eastgate	Members		
Work Programme	Democratic Services	Officers		
12 November 2018				
Highways England Update	Highways England Update	Officers		
Task Force Priorities List/ Mitigation Schedule	Anna Eastgate	Members		
Response to Consultation	Anna Eastgate	Officers		
Business Views	Anna Eastgate	Officers		
Next Steps for Consultation	Anna Eastgate	Officers		
Work Programme	Democratic Services	Officers		
10 December 2018				
Highways England Update	Highways England Update	Officers		
Response to Statutory Consultation	Anna Eastgate	Officers		
Task Force Priorities List/ Mitigation Schedule	Anna Eastgate	Members		
Work Programme	Democratic Services	Officers		
14 January 2019				
Highways England Update	Highways England Update	Officers		

Work Programme	Democratic Services	Officers			
11 February 2019					
Highways England Update	Highways England Update	Officers			
Work Programme	Democratic Services	Officers			
11 March 2019					
Highways England Update	Highways England Update	Officers			
Work Programme	Democratic Services	Officers			
29 April 2019					
Highways England Update	Highways England Update	Officers			
Work Programme	Democratic Services	Officers			

This page is intentionally left blank